APPENDIX C PIC COMMENTS (June 17, 2015)



MMM Group Limited 2655 North Sheridan Way, Suite 300 Mississauga, ON Canada LSK 2P8 t: 905.823.8500 | t: 905.823.8503

www.mmmgrouplimited.com

August 20, 2015



Re: Trafalgar Road (Regional Road 3) Transportation Corridor Improvements Steeles Avenue (Regional Road 8) to Highway 7 Class Environmental Assessment Study Halton Region

Dear

On behalf of Halton Region, we would like to thank you for attending the Public Information Centre (PIC) for the above-noted study on June 17, 2015 and for providing your comments to the Project Team.

Your preference for Alternative 2 has been noted. While Alternative 2 as a bypass corridor would have fewer residential impacts, the analysis and evaluation completed took into consideration a variety of factors related to socio-economic environment, cultural environment, natural environment, transportation, as well as cost and constructability. The analysis and evaluation was carried out based on input from specialists in the respective areas and reviewed with relevant technical agencies. It is recognized that all the alignment alternatives being considered would have varying degrees of impacts associated with each factor group; however the preferred alternative was selected based on the best balance amongst all the factor groups. Alternative 1 (i.e. widening along existing Trafalgar Road) has been identified as the technically preferred alternative. The next phase of the project will focus on the preliminary design of Alternative 1 and associated mitigation measures. If you are interested in further details regarding the aforementioned analysis and evaluation please feel free to contact the Project Team for further information.

Thank you for your interest in the Trafalgar Road Class EA Study. Should you have further questions, please feel free to contact the undersigned at 905-823-8500 or ahmedn@mmm.ca.

Yours truly, MMM Group Limited

Neil Ahmed, P.Eng. Project Manager

MALLI



Trafalgar Road (Regional Road 3) Transportation Corridor Improvements Steeles Avenue (Regional Road 8) to Highway 7 Class Environmental Assessment Study Recei

Received at PIC#2
June 17, 2015

Public Consultation Centre #2
Wednesday, June 17, 2015
Mold Masters SportsPlex, 221 Guelph Street, Halton Hills

COMMENT SHEET

MR PREF. IS 4CT 2. KONSON: - MINNINAL INPACT FOR PEXS PR. - CAPACITY EDLARSEMENT ENSY. - BLENDING-IN (OF VIADUCTS, B)	
- MINNIMAC INPACT FOR PEXS PR CAPACITY ENARGEMENT ENSY BLENDING-IN (OF VIADUCTS, B)	
- MINNINAL INPACT FOR PEXS PR CAPACITY ENARGEMENT ENSY BLENDING-IN (OF VIADUCTS, B)	
- CAPACITY EXHARSEMENT EXTY, - BLENDING-IN (OF VIADUCTS, B)	Variable Control of the Control of t
- CAPACITY EXAMPLEMENT EXTY, - BIENDING-IN (OF VIADUCTS, B)	OPER THES
- BLENDING-IN COF VIADUETS, BA	
	122
	cinse,
16XHS) OASY.	
- BUILDING NOT BOTHERING DIST	TING
TRAFACZAR ROAD	
()	
(en ;)	
- DEF. NOT TRAFFIC DUEXFLOW	70
11	
HOSPITAL, EX. ALEA.	
Place your completed comment sheet in the box provided or return by Friday, July 3, 2015 to:	
Mr. Neil Ahmed, P. Eng., Project Manager MMM Group	
2655 North Sheridan Way	
Mississauga, Ontario L5K 2P8	
Phone: 905-823-8500	
Fax: 905-823-8503	
Email: AhmedN@mmm.ca	
PLEASE PRINT	
Name:	
Address:	
A CONTRACTOR OF THE PROPERTY O	



MMM Group Limited 2655 North Sheridan Way, Suite 300 Mississauga, ON Canada LSK 2P8 t: 905.823.8500 | f: 905.823.8503

www.mmmgrouplimited.com

August 20, 2015

Re: Trafalgar Road (Regional Road 3) Transportation Corridor Improvements Steeles Avenue (Regional Road 8) to Highway 7 Class Environmental Assessment Study Halton Region

Dear

On behalf of Halton Region, we would like to thank you for attending the Public Information Centre (PIC) for the above-noted study on June 17, 2015 and for providing your comments to the Project Team.

Your preference for Alternative 1C has been noted. The analysis and evaluation completed took into consideration factors in socio-economic environment, cultural environment, natural environment, transportation, as well as cost and constructability of each alternative. The analysis and evaluation was carried out based on input from specialists in the respective areas and have been reviewed with relevant technical agencies. It is recognized that all the alignment alternatives being considered would have varying degrees of impacts associated with each factor group, with Alternatives 2 and 3 having particularly high impacts to the natural environment and requiring greater long-term road maintenance costs. The preferred alternative was ultimately selected based on the best balance amongst all the factor groups. Alternative 1 (i.e. widening along existing Trafalgar Road) has been identified as the technically preferred alternative. The next phase of the project will focus on refinements to the plan, selection of a preference from Alternatives 1A, 1B or 1C and the preliminary design of that alternative and associated mitigation measures to accommodate some of the community impacts that it represents.

Thank you for your interest in the Trafalgar Road Class EA Study. Should you have further questions, please feel free to contact the undersigned at 905-823-8500 or ahmedn@mmm.ca.

Yours truly, MMM Group Limited

Neil Ahmed, P.Eng. Project Manager

MARLI



Trafalgar Road (Regional Road 3) Transportation Corridor Improvements Steeles Avenue (Regional Road 8) to Highway 7 Re

Class Environmental Assessment Study

Received at PIC#2 June 17, 2015

Public Consultation Centre #2
Wednesday, June 17, 2015
Mold Masters SportsPlex, 221 Guelph Street, Halton Hills

COMMENT SHEET

COMMENTS
The planning that has been don't since
The planning that has been done since the first public meeting is impressive
The Trafalgar corridor is by far the logical to finost cost effective chace
Lai DA Last ast all Aire
regised & prost cost effective charge
~ 1 ~ 4· 0 / 1· 0 ~ 0 fg _ 0· 1 = 1
forticularly the thermative C
Decauce of feares, the village of
Steward town intact and gives the
Le environne dal implet on 2 and 60 full of will fe and foul that would be described by the servery by these
their properties rather than Kaying
to access from Trafalant road.
100 ani Alimant of m 3 2-5
3
6 - The Title of T
100 men : 0 10. 4 7 7 5 8 2 9 9 9 10 10
full of weld the and foul that would
Use disrupted severy by these
choices.
As a taxpayor, lave concerns about the additional costs to man fair is sold de Johns the danger vehicles that travel thought to ope
about the additional costs to.
maintain 2 roads in either "Aftern
2 or 3 " is 30/0 = 0 = 100 us the danger
it in the landing
Val: - Da = +0 th tank (Thank of the day of
The state of the s
Place your completed comment sheet in the box provided or return by Friday, July 3, 2015 to:
hace your completed comment sheet in the box provided of return by Priday, July 3, 2015 to.
to Mail Aband O. Fox Desirat Manager
fr. Neil Ahmed, P. Eng., Project Manager MMM Group
655 North Sheridan Way
fississauga, Ontario L5K 2P8
Phone: 905-823-8500
ax: 905-823-8503
mail: AhmedN@mmm.ca
PLEASE PRINT
lame:
address:
hank you for your participation. The purpose of the information being gathered on this form is to ensure that further information, when it becomes



Trafalgar Road (Regional Road 3) Transportation Corridor Improvements Steeles Avenue (Regional Road 8) to Highway 7 Class Environmental Assessment Study

Received at PIC#2 June 17, 2015

Public Consultation Centre #2 Wednesday, June 17, 2015 Mold Masters SportsPlex, 221 Guelph Street, Halton Hills

COMMENT SHEET

to divert tracks	away from Maple Are.
	neil tadd centesech possible away from Magle Are.
	- Councillon ward 3.
	4.10
lace your completed comment sheet in the	e box provided or return by Friday, July 3, 2015 to:
fr. Neil Ahmed, P. Eng., Project Manager	
MMM Group	
655 North Sheridan Way	
fississauga, Ontario L5K 2P8 Phone: 905-823-8500	
ax: 905-823-8503	
mail: AhmedN@mmm.ca	
.maii. Annieure minim.ca	
PLEASE PRINT	
Name:	
Address:	
37 T T T T T T T T T T T T T T T T T T T	Postal Code:
	Postal Code:



2655 North Sheridan Way, Suite 300 Mississauga, ON Canada L5K 2P8 t: 905.823.8500 | f: 905.823.8503

www.mmmgrouplimited.com

August 20, 2015



Re: Trafalgar Road (Regional Road 3) Transportation Corridor Improvements Steeles Avenue (Regional Road 8) to Highway 7 Class Environmental Assessment Study Halton Region

Dear

On behalf of Halton Region, we would like to thank you for attending the Public Information Centre (PIC) for the above-noted study on June 17, 2015 and for providing your comments to the Project Team.

It is recognized that there have been previous studies carried out regarding Trafalgar Road. While the previous study in 2010 was related to the short term operational needs on the corridor, the current Class EA Study focuses on the long term needs on Trafalgar Road to the year 2031 planning horizon. This current EA Study supersedes the previous Trafalgar Road EA Study between 10 Side Road and Highway 7.

The preliminary plan of the preferred alternative is being refined based on comments received at the Public Information Centre. In the next phase of the study, meetings with individual property owners will be arranged to discuss the proposed improvements on the Trafalgar Road corridor on a case by case basis. You will likely be contacted in the near future.

Thank you for your interest in the Trafalgar Road Class EA Study. Should you have further questions, please feel free to contact the undersigned at 905-823-8500 or ahmedn@mmm.ca.

Yours truly, MMM Group Limited

Neil Ahmed, P.Eng. Project Manager



Trafalgar Road (Regional Road 3) Transportation Corridor Improvements Steeles Avenue (Regional Road 8) to Highway 7 Class Environmental Assessment Study Rec

Received at PIC#2 June 17, 2015

Public Consultation Centre #2
Wednesday, June 17, 2015
Mold Masters SportsPlex, 221 Guelph Street, Halton Hills

COMMENT SHEET

COMMENTS
I regide at the intersection of
and.
I am most frustrated on the extensive spend on
studies of Trafalger Road over the last four
decades; Sovernment money should be to
improve traffic flow (roads) not studies. I
would appreciate a true statement of
study costs to date.
group constraint
In previous studies an afternative voute
west of Stewarttown and between
Trafalcar Road to #7 north of
20th Sidy Road was serously discussed.
This route would reduce flow on, the
existing load. This alternative
could be constructed with minimal
disruption to existing traffic.
The Landauge of many hours and hours
The tacpayers of many years are being
displaced of not valued! The west
alternative would provide an
great in proved traffic flow and
neduce flow on the existing structure
I would like to know, agap it, my home
I would like to know agap it, my home
18 to be exprogration like to plan
15 to be expressionated as -1 have gain Place your completed comment sheet in the box provided or return by Friday, July 3, 2015 to:
M. Nell About O. For Project Manager
Mr. Neil Ahmed, P. Eng., Project Manager MMM Group
2655 North Sheridan Way
Mississauga, Ontario L5K 2P8
Phone: 905-823-8500
Fax: 905-823-8503 Email: AhmedN@mmm.ca
PLEASE P
Name:
Address:



2655 North Sheridan Way, Suite 300 Mississauga, ON Canada L5K 2P8 t: 905.823.8500 | f: 905.823.8503

www.mmmgrouplimited.com

August 20, 2015



Re: Trafalgar Road (Regional Road 3) Transportation Corridor Improvements Steeles Avenue (Regional Road 8) to Highway 7 Class Environmental Assessment Study Halton Region

Dear

On behalf of Halton Region, we would like to thank you for attending the Public Information Centre (PIC) for the above-noted study on June 17, 2015 and for providing your comments to the Project Team.

Thank-you for your comments at PIC 2 and for those sent by email on July 12, 2015... (per intro paragraph in final letters)

Your support regarding the proposed improvements to the Hornby Road / Trafalgar Road intersection has been noted. Also, thank you for the photos of property flooding. Your concerns related to drainage problems in the area have been noted by the Project Team and will be considered in the design process as the project progresses in the coming months. We may be contacting you to discuss this further in order to better understand all aspects at this location.

Thank you for your interest in the Trafalgar Road Class EA Study. Should you have further questions, please feel free to contact the undersigned at 905-823-8500 or ahmedn@mmm.ca.

Yours truly, MMM Group Limited

Neil Ahmed, P.Eng. Project Manager



Trafalgar Road (Regional Road 3) Transportation Corridor Improvements Steeles Avenue (Regional Road 8) to Highway 7 Class Environmental Assessment Study Rec

Received at PIC#2 June 17, 2015

Public Consultation Centre #2
Wednesday, June 17, 2015
Mold Masters SportsPlex, 221 Guelph Street, Halton Hills

COMMENT SHEET

COMMENTS

This is on a positive note. my wife and
I reviewed the future plans for the road
improvement and residential decess to
Road Seergetewn.
First of all thank you for listening to our complaints and suggestions and we have please
with the viable solution that we see on
the charts.
Thank you
We look solvand to seeing this solution
and satisfied with the proposed plan.
and artificial with the bland bland
and sauspen win the proposed plan!
Thanks once again
Place your completed comment sheet in the box provided or return by Friday, July 3, 2015 to:
Mr. Neil Ahmed, P. Eng., Project Manager
MMM Group
2655 North Sheridan Way
Mississauga, Ontario L5K 2P8
Phone: 905-823-8500 Fax: 905-823-8503
Email: AhmedN@mmm.ca
PLEASE PRINT
Name:
Address:

Attachments:

DSC-j.jpg; DSC00011.jpg; DSC00012.jpg; DSC03983.jpg; DSC03984.jpg

From:

Sent: July-12-15 4:02 AM

To: Neil Ahmed


Cc: jeffrey.reid@halton.ca

Subject: Re

Sorry for my late response to the proposals in regards to the improvements for access to my residence. I was very impressed with the ideas put forward to resolve the issues in regards to the access to my property. I thank you very much for that.


While you are addressing that please also consider the drainage problems along Hornby Rd especially in front of my house as you can see from the attached photos. This is something I had failed to bring up earlier. This is also an issue for me. The fence post are all rotting and I can hardly plant any shrubs or tress in the front of my house.


Thanks once again













2655 North Sheridan Way, Suite 300 Mississauga, ON Canada L5K 2P8 t: 905.823.8500 | 1: 905.823.8503

www.rnmmgrouplimited.com

August 20, 2015



Re: Trafalgar Road (Regional Road 3) Transportation Corridor Improvements Steeles Avenue (Regional Road 8) to Highway 7 Class Environmental Assessment Study Halton Region

Dear

On behalf of Halton Region, we would like to thank you for attending the Public Information Centre (PIC) for the above-noted study on June 17, 2015 and for providing your comments to the Project Team.

Your preference for Alternative 2 has been noted. While Alternative 2 as a bypass corridor would have fewer residential impacts, the analysis and evaluation completed took into consideration a variety of factors related to socio-economic environment, cultural environment, natural environment, transportation, as well as cost and constructability. The analysis and evaluation was carried out based on input from specialists in the respective areas and have been reviewed with relevant technical agencies. It is recognized that all the alignment alternatives being considered would have varying degrees of impacts associated with each factor group; however the preferred alternative was selected based on the best balance amongst all the factor groups. While Alternative 1 (i.e. widening along existing Trafalgar Road) has been identified as the technically preferred alternative, Alternative 2 has significant challenges associated with crossing the Black Creek valley and would fragment key natural and agricultural lands. The environmental and economic costs associated with doing so were deemed to be too high to consider further. The next phase of the project will focus on refinements to the plan, selection of a preference from Alternatives 1A, 1B or 1C and the preliminary design of that alternative and associated mitigation measures to accommodate some of the community impacts that it represents. If you are interested in further details on the aforementioned analysis and evaluation please feel free to contact the Project Team for further information.

Thank you for your interest in the Trafalgar Road Class EA Study. Should you have further questions, please feel free to contact the undersigned at 905-823-8500 or ahmedn@mmm.ca.

Yours truly, MMM Group Limited

Neil Ahmed, P.Eng. Project Manager

MARLI



Trafalgar Road (Regional Road 3) Transportation Corridor Improvements Steeles Avenue (Regional Road 8) to Highway 7 Class Environmental Assessment Study

Received at PIC#2 June 17, 2015

Public Consultation Centre #2
Wednesday, June 17, 2015
Mold Masters SportsPlex, 221 Guelph Street, Halton Hills

COMMENT SHEET

-Showing actual numbers to culculate overall estimated costs vould be beneficial
- Option 1 deplaces formities and splits a community
-Option 2 mades the most sense for the community of Georgetoun
- Displacing a few trees is easier than displacing people
- It hould be nice to show an objective view on the project instant of showing how "professed" one option is over another
· Other than the "Natural Environment" fautor, nothing has been demonstrated that show option 1 is host for everyone
· Disrupting the Georgetous Community with Option 1 over a spoon of 5 years of construction will teser irritate everyone who lives off of Traffolger
- Show some oxymbus and stop just listening to the squimels.
Place your completed comment sheet in the box provided or return by Friday, July 3, 2015 to:
Mr. Neil Ahmed, P. Eng., Project Manager
MMM Group 2655 North Sheridan Way
Mississauga, Ontario L5K 2P8
Phone: 905-823-8500
Fax: 905-823-8503
Email: AhmedN@mmm.ca
PLEASE PRINT
Name:
Address:
Postal Code:



2655 North Sheridan Way, Suite 300 Mississauga, ON Canada LSK 2P8 t: 905.823.8500 | f: 905.823.8503

www.mmmgrouplimited.com

August 20, 2015

Ann Lawlor Manager, Devereaux House 30 Albert Street Georgetown, Ontario L7G 2B1

Re: Trafalgar Road (Regional Road 3) Transportation Corridor Improvements Steeles Avenue (Regional Road 8) to Highway 7 Class Environmental Assessment Study Halton Region

Dear Ms. Lawlor,

On behalf of Halton Region, we would like to thank you for attending the Public Information Centre (PIC) for the above-noted study on June 17, 2015 and for providing the Project Team with your comments and Heritage Impact Statement via email on July 6, 2015.

Thank-you for your comments and the Heritage Impact statement sent to us via email on July 6, 2015 (per intro paragraph in final letters)

The Project Team understands the cultural heritage significance of Devereaux House and will take this into consideration when selecting a preference amongst Alternatives 1A, 1B and 1C.

The physical infrastructure (i.e. sidewalk) associated with Alternatives 1A and 1C would be located within the Region's right-of-way. There may be minor impact associated with the lawn area at Devereaux due to grading if Alternative 1B is selected; details of which will be finalized during detailed design.

The mitigation measures proposed in the Heritage Impact Statement dated June 2015 have been noted and will be taken into consideration over the next phase of the study.

Thank you for your interest in the Trafalgar Road Class EA Study. Should you have further questions, please feel free to contact the undersigned at 905-823-8500 or ahmedn@mmm.ca.

Yours truly, MMM Group Limited

Neil Ahmed, P.Eng. Project Manager

MARLI

Stefan Sirianni

From: ann@devereauxhouse.ca
Sent: July-06-15 2:03 PM

To: Reid, Jeffrey

Subject: Revised Comments - Devereaux House

Attachments: Heritage Impact Statement-Devereaux House- Rev.pdf

Hello Jeffrey

Further to our phone conversation today, attached please find revised comments regarding the Heritage Impact to Devereaux House of the Trafalgar Rd. Corridor Improvements.

Kindly discard previously submitted reports.

Thank you for your consideration of our concerns.

Ann Lawlor

Devereaux House

Heritage Impact Statement – Devereaux House

Widening and reconstruction of Trafalgar Road Proposal by Halton Region June, 2015



Devereaux House - a self-sustaining cultural asset of the Town of Halton Hills which is managed by a non-profit board of directors. Its unique architecture, well maintained features and ambience contribute to its success as a loved and lively designated heritage facility which is enjoyed by the residents of our community.

Trafalgar Road Design alternative as presented by Halton Region are Options 1A, 1B and 1C. These were reviewed by the Friends of Devereaux House board of directors and the following notes are submitted as statements of the impact of these alternatives.

As a Designated Heritage Property, the Provincial Policy Statement requires special care to minimize or avoid development which would negatively impact heritage features. References are contained in this report.

Negative Impacts of the Proposed Widening of Trafalgar Road

Negative impacts of all the options include:

- More than doubling of the width in Trafalgar Rd from 2 lane to 5 (including turning lane) in front of the property. This is a significant change from rural road with open grassy ditches to urban highway. This roadway design isolates and is unsympathetic with the character of the circa 1860 designated farm property.
- Potential changes in grade which will isolate the property and distort the significant rural views and vistas

- Land disturbances may alter drainage patterns and affect the sensitive water management both at the building and landscaped areas (especially allotment garden).
- Construction disturbances of the building (including inground geothermal heating system) and landscaping
- Disturbance of the water table (very shallow in this vicinity) and well which services the building
- Construction activity will diminish the attractiveness of the property for rental purposes and income will be lost over the period of construction. Use and enjoyment of allotment garden will be degraded.
- The welcoming entrance to the property will be lost and it will be confusing for the public and visitors to access the building.
- Additional road maintenance, particularly winter plowing, will be required to access the building along the gravel roadway which currently runs behind Devereaux House.

Option 1B is the least favoured option since it totally isolates the property from its surrounding environment to the point that the building would significantly lose its appeal, operating programs and revenues would be negative and heritage attributes would be diminished.

While the preferred option of the Friends of Devereaux House is No Change to the roadway, we believe that by minimizing the width of the roadway, and through buffering and set backs, the negative impact of the proposals 1A and 1C could be tolerable.

Mitigation Proposals

- Minimum 20' setback of grassed/landscaped boulevard or ditched area from the picket fence to the multi-use pathway (if in place), or to the curb. (It is suggested that a multi-use path is needed on only one side of the road given the small number of residences in this section of Trafalgar Road.)
- During construction, monitor building for damages and stability, water table, landscape, etc
- Enhanced landscaping, including mature evergreens (hedgerow) to create a sympathetic buffer, noise mitigation and privacy screen from the end of the existing picket fence north to the Sport Park entrance and then west approximately 50 feet along the northern perimeter of the Devereaux precinct.
- Extend the picket fence, move the existing gates (with electrical) and create a walkway
 from the multi-use path through the repositioned gates to the House. Sod the gravel
 driveway which will be rendered obsolete. Landscape the south exit onto Trafalgar Road
 which will be rendered obsolete.
- Special permanent signage will be needed to direct patrons into the park to access the House
- Roadway/pathway lighting to be confirmed with the diffusion and style to complement House program schedules and design

Grades to be analyzed in additional detail.

Why Devereaux House is Special

Notes from the Designation Report Submitted to the Town of Halton Hills, December 2013

Devereaux House is a property designated under the Ontario Heritage Act located at 11494 Trafalgar Road, Esquesing Township, in the Town of Halton Hills, and being part of Concession 7 Lot 18.

The site is an excellent example of the second stage of farm development in the area after the prosperity generated by the trade in agricultural crops with England allowed for the construction of enhanced and embellished dwellings by the prosperous community. The site contains an exceptional example of a 19th century simple High Victorian farmhouse, assumed to have been built in the 1860s.

... The brick house has remained intact with minor modification to its structure since it was first constructed. It served as a home until its purchase by the Town of Halton Hills in 1999. Then, it was vacated and deemed to be structurally unsound for occupation.

Boarded up for close to six years, the house was about to be demolished when a community group, the Friends of Devereaux House, persuaded the Town to preserve it. The group undertook a major fundraising effort, solicited professional and volunteer labour, and restored the house over a four year period. The intent was to recreate the 19th century features of the building for the heritage appreciation and enjoyment of the residents of Halton Hills.

With a nod to the conservation and sustainable lifestyles of the original owners, and to keep operating costs low, the group built in 21st century energy conservation measures including a zoned geothermal heating system, led and compact fluorescent high efficiency lighting, low flush toilets, on-demand water heating, extra insulation and custom storm windows. These have been designed into the building without sacrificing the heritage features.

Devereaux House is currently owned by the Town of Halton Hills and continues to be managed by the Friends of Devereaux House. The second floor serves as the administrative offices of the Georgetown Soccer Club and the main floor is decorated to the late 19th century and available for community events and social occasions on a rental basis....

.... Statement of Cultural Heritage Value or Interest

Design or Physical Value

The building, with notable interior and exterior architectural features, is an exceptional example of a 19th century simple High Victorian farmhouse.

Historical or Associative Value

The site is an excellent example of the second stage of farm development in Esquesing Township after the prosperity generated by the trade in agricultural crops with England allowed for the construction of enhanced and embellished dwellings. This one-and-a-half-storey brick home was built to provide a more comfortable and stable living structure for the Devereaux farm family. The house would have replaced their log cabin, built some three

decades earlier when Elijah Devereaux, a soldier with links to United Empire Loyalists, first purchased and settled on the land in 1831.

Contextual Value

Devereaux House, located as it is within a community park, will continue to evoke memories of the rural landscape which has defined the character of Esquesing Township since the mid 1800's. The vista created by the house and its surroundings are unique and will become more precious as north Halton transforms from rural to urban in nature....¹

The Cultural Heritage Landscape Surrounding Devereaux House

The precinct within the park for which the Friends have responsibility extends to the Trafalgar Road main entrance to the Sports Park on the north and to the Trafalgar Road secondary exit on the south. The western boundary is the gravel roadway which services parking areas and leads out of the park. The eastern boundary is Trafalgar Road.

The Friends of Devereaux House have continued to enhance the heritage landscape surrounding the building by:

- preparing a site landscape plan which is being implemented in phases. An outdoor event space north of the House which may be used for celebrations such as weddings is part of that plan.
- building a gravel parking area,
- installing a flagstone entryway and steps,
- restoring the front gardens and planting native flowering hedges,
- constructing a picket fence,
- rebuilding the outbuilding and
- installing a community allotment garden.

All of these attributes, features and views contribute to the unique farm heritage landscape which is valued and is being conserved for its important contribution to our understanding of Esquesing Township history.

Provincial Policy – Conservation of Heritage Assets

Section 2.6 (Cultural Heritage and Archaeology) of the 2014 Provincial Policy Statement reads:

- 2.6.1 Significant built heritage resources and significant cultural heritage landscapes shall be conserved.²
- 2.6.3 Planning authorities shall not permit development and site alteration on adjacent lands³ to protected heritage property except where the proposed development and site alteration has been evaluated and it has been demonstrated that the heritage attributes of the protected heritage property will be conserved.

This policy provides that mitigative measures or alternative development approaches may be

¹ Devereaux House Heritage Designation Report to the Council of the Town of Halton Hills, December, 2013.

² The Planning Act defines "conserved" as "the identification, protection, use and/or management of cultural heritage and archaeological resources in such a way that their heritage values, attributes and integrity are retained."

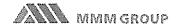
^{3 ...} and defines adjacent lands "as those lands contiguous to a protected heritage property..."

required to conserve the heritage attributes of a protected heritage property through a forma conservation plan. Buffer areas can be defined based on the specific heritage attributes identified for the protected heritage property.

Friends of Devereaux House, June, 2015.

Further information contact:

Ann Lawlor Manager, Friends of Devereaux House c/o 30 Albert St. Georgetown, ON L7G 2B1 905-877-5662 (res) ann@devereauxhouse.ca



2655 North Sheridan Way, Suite 300 Mississauga, ON Canada L5K 2P8 t: 905.823.8500 | f: 905.823.8503

www.mmmgrouplimited.com

August 20, 2015



Re: Trafalgar Road (Regional Road 3) Transportation Corridor Improvements
Steeles Avenue (Regional Road 8) to Highway 7
Class Environmental Assessment Study
Halton Region

Dear

On behalf of Halton Region, we would like to thank you for attending the Public Information Centre (PIC) for the above-noted study on June 17, 2015 and for providing your comments to the Project Team.

Your preference for Alternative 3 has been noted. While Alternative 3 as a bypass corridor would have fewer residential impacts, the analysis and evaluation completed took into consideration a variety of factors related to socio-economic environment, cultural environment, natural environment, transportation, as well as cost and constructability. The analysis and evaluation was carried out based on input from specialists in the respective areas and have been reviewed with relevant technical agencies. It is recognized that all the alignment alternatives being considered would have varying degrees of impacts associated with each factor group; however the preferred alternative was selected based on the best balance amongst all the factor groups. While Alternative 1 (i.e. widening along existing Trafalgar Road) has been identified as the technically preferred alternative, Alternative 3 would not resolve existing transportation issues in Stewarttown, such as traffic delays caused by at-grade rail crossings. Improvements to these issues would serve to reduce traffic on community streets adjacent to Trafalgar Road which are currently being used to bypass traffic along the corridor. The proposed closure of the south end of Stewarttown Road would accommodate a higher (raised) Black Creek crossing, which currently experiences flooding during major storm events. Easier access to Stewarttown Road and the community would be provided via a signalized intersection at the north end.

The next phase of the project will focus on refinements to the alternatives, selecting a preference from Alternatives 1A, 1B and 1C, preliminary design and associated mitigation measures. If you are interested in further details regarding the aforementioned analysis and evaluation please feel free to contact the Project Team for further information.

Thank you for your interest in the Trafalgar Road Class EA Study. Should you have further questions, please feel free to contact the undersigned at 905-823-8500 or ahmedn@mmm.ca.

Yours truly, MMM Group Limited

Neil Ahmed, P.Eng. Project Manager

MARLI



Trafalgar Road (Regional Road 3) Transportation Corridor Improvements Steeles Avenue (Regional Road 8) to Highway 7 Class Environmental Assessment Study Reg

Received at PIC#2 June 17, 2015

Public Consultation Centre #2
Wednesday, June 17, 2015
Mold Masters SportsPlex, 221 Guelph Street, Halton Hills

COMMENT SHEET

freter	by-pass #3	,
-	minimize impact on	houses in Toofalpar
	horses on Harrison	
		, ,
- 4	able preatest agos	area south of Harr
- n	o closure of south	end of Steenan Houn Rd
econd c	hoice # 1A	
Place vour comple	led comment sheet in the box provided or return by F	riday, July 3, 2015 to:
	ted comment sheet in the box provided or return by F	riday, July 3, 2015 to:
Mr. Neil Ahmed, P	ted comment sheet in the box provided or return by F Eng., Project Manager	riday, July 3, 2015 to:
Mr. Neil Ahmed, P MMM Group 2655 North Sherid	. Eng., Project Manager an Way	riday, July 3, 2015 to:
Mr. Neil Ahmed, P MMM Group 2655 North Sherid Mississauga, Onta	. Eng., Project Manager an Way rio L5K 2P8	riday, July 3, 2015 to:
Mr. Neil Ahmed, P MMM Group 2655 North Sherid Mississauga, Onta Phone: 905-823-8	Eng., Project Manager an Way rio L5K 2P8 500	riday, July 3, 2015 to:
Mr. Neil Ahmed, P MMM Group 2655 North Sherid Mississauga, Onta	Eng., Project Manager an Way rio L5K 2P8 500	riday, July 3, 2015 to:
Mr. Neil Ahmed, P MMM Group 2655 North Sherid Mississauga, Onta Phone: 905-823-8 Fax: 905-823-8503	Eng., Project Manager an Way rio L5K 2P8 500	riday, July 3, 2015 to:
Mr. Neil Ahmed, P MMM Group 2655 North Sherid Mississauga, Onta Phone: 905-823-8 Fax: 905-823-8503	Eng., Project Manager an Way rio L5K 2P8 500	riday, July 3, 2015 to:



MMM Group Limited 2655 North Sheridan Way, Suite 300 Mississauga, ON Canada LSK 2P8 t: 905.823.8500 | f: 905.823.8503

www.mmmgrouplimited.com

August 20, 2015



Re: Trafalgar Road (Regional Road 3) Transportation Corridor Improvements Steeles Avenue (Regional Road 8) to Highway 7 Class Environmental Assessment Study Halton Region

Dear

On behalf of Halton Region, we would like to thank you for attending the Public Information Centre (PIC) for the above-noted study on June 17, 2015 and for providing your comments to the Project Team.

Discussions between the Project Team and The MTO regarding a Highway 7 / Lindsay Court access are ongoing. Resolving existing sightline issues at the Lindsay Court / Trafalgar Road access is a priority and will be examined further in the next stage of the design process.

Thank you for your interest in the Trafalgar Road Class EA Study. Should you have further questions, please feel free to contact the undersigned at 905-823-8500 or ahmedn@mmm.ca.

Yours truly, MMM Group Limited

WIAL

Neil Ahmed, P.Eng. Project Manager



Trafalgar Road (Regional Road 3) Transportation Corridor Improvements Steeles Avenue (Regional Road 8) to Highway 7 Class Environmental Assessment Study Rec

Received at PIC#2 June 17, 2015

Public Consultation Centre #2
Wednesday, June 17, 2015
Mold Masters SportsPlex, 221 Guelph Street, Halton Hills

COMMENT SHEET

-	~ 1		-		20
	υn	ЯΜ		NΙ	2

Hwy	#7	DRI		- T	TE IN	70	LINDS	Ay e	OURT	+ 60
ULY				7,4	WITH	LIN	20819	COU		0 714
-()		MAFAR	GAR							
]		Huy	7					
311	-									
7		/	7,44							
	+60	MONE P	RIVEWAY							
-(-	1/KE									
(")		11/400	DSAY CR	T TO	CHANE	CON	4 a- D1	Acc	-es >	TO Huy
1	TIEIN	wy			2.11400		Cicoc	7700	2 33 7	
=	2011	FER DR	IVEWAY S	CAN	ALSO	TIE	12 70	7415	EXIT	

PLEASE PRINT

Mississauga, Ontario L5K 2P8

Email: AhmedN@mmm.ca

Phone: 905-823-8500 Fax: 905-823-8503

Name:

Address:



2655 North Sheridan Way, Suite 300 Mississauga, ON Canada L5K 2P8 t: 905.823.8500 | f: 905.823.8503

www.mmmgrouplimited.com

August 20, 2015



Re: Trafalgar Road (Regional Road 3) Transportation Corridor Improvements Steeles Avenue (Regional Road 8) to Highway 7 Class Environmental Assessment Study Halton Region

Dear

On behalf of Halton Region, we would like to thank you for attending the Public Information Centre (PIC) for the above-noted study on June 17, 2015 and for providing your comments to the Project Team.

The intersection configuration at Trafalgar Road / Highway 7 intersection would continue to provide a southbound directional move on Highway 7. Highway 7 is a provincial road under the jurisdiction of the Ministry of Transportation of Ontario and as such is a higher order road link; any change in configurations on Highway 7 is beyond the scope of this project.

Thank you for your interest in the Trafalgar Road Class EA Study. Should you have further questions, please feel free to contact the undersigned at 905-823-8500 or ahmedn@mmm.ca.

Yours truly, MMM Group Limited

Neil Ahmed, P.Eng. Project Manager

MAAL





Trafalgar Road (Regional Road 3) Transportation Corridor Improvements Steeles Avenue (Regional Road 8) to Highway 7 Class Environmental Assessment Study Rec

Received at PIC#2 June 17, 2015

Public Consultation Centre #2
Wednesday, June 17, 2015
Mold Masters SportsPlex, 221 Guelph Street, Halton Hills

COMMENT SHEET

COMMENTS IN VIOLE NAVE OF US TO LEAVE TO ATALOAD COLUMN
IN WOLD MAKE SENS TO HAVE TRAFALGAR CONTINUE. IN STRAIGHT LINE FROM HWF NORTH-SOUTH AND BE THE MAIN ROAD.
IN STRAIGHT UNE TRUNG HWY NORTH-SOUTH AND BE THE MAIN
KOAB, AS OPOSED TO LEAVE HOWY + THE MAIN KOAD.
Place your completed comment sheet in the box provided or return by Friday, July 3, 2015 to:
Mr. Neil Ahmed, P. Eng., Project Manager
MMM Group
2655 North Sheridan Way
Mississauga, Ontario L5K 2P8
Phone: 905-823-8500
Fax: 905-823-8503
Email: AhmedN@mmm.ca
PLEASE PRINT
Name:
_
Address:



Trafalgar Road (Regional Road 3) Transportation Corridor Improvements Steeles Avenue (Regional Road 8) to Highway 7 Class Environmental Assessment Study Rec

Received at PIC#2 June 17, 2015

Public Consultation Centre #2
Wednesday, June 17, 2015
Mold Masters SportsPlex, 221 Guelph Street, Halton Hills

COMMENT SHEET

COMMENTS	1
Change the curve on The HXYY+ Com	ug
South Even Acton Where it meets Trafalgo	in to
continues about the trulk's straight should	That
As it Idales in the market HARY?	· Out
As it wolfer in hotel , with the	outin
countinuously Towards quelph T. yma	1 944
a 2 I leve Troad. My suggestion 15,70 L	ique.
HKM 7 West Lound down oft a 909 and	le alt
the intersection with inatargas.	
The windred only in a gar.	
Place your completed comment sheet in the box provided or return by Friday, July 3, 2015 to:	
Mr. Neil Ahmed, P. Eng., Project Manager	
MMM Group	
2655 North Sheridan Way	
Mississauga, Ontario L5K 2P8	
Phone: 905-823-8500	
Fax: 905-823-8503	
Email: AhmedN@mmm.ca	
PLEASE PRINT	
Name:	
The state of the s	
Address:	



Trafalgar Road (Regional Road 3) Transportation Corridor Improvements Steeles Avenue (Regional Road 8) to Highway 7 Class Environmental Assessment Study

Received at PIC#2 June 17, 2015

Public Consultation Centre #2 Wednesday, June 17, 2015 Mold Masters SportsPlex, 221 Guelph Street, Halton Hills

COMMENT SHEET

COMMENTS	
# 12	
-10	
Place your completed comment sheet in the box provided or return	by Friday, July 3, 2015 to:
Mr. Neil Ahmed, P. Eng., Project Manager	
MMM Group	
2655 North Sheridan Way	
Mississauga, Ontario L5K 2P8	
Phone: 905-823-8500	
Fax: 905-823-8503	
Email: AhmedN@mmm.ca	
PLEASE PRINT	
Name:	
Address:	
WY00 170	Postal Code:



2655 North Sheridan Way, Suite 300 Mississauga, ON Canada L5K 2P8 t: 905.823.8500 | 1: 905.823.8503

www.mmmgrouplimited.com

August 20, 2015



Re: Trafalgar Road (Regional Road 3) Transportation Corridor Improvements Steeles Avenue (Regional Road 8) to Highway 7 Class Environmental Assessment Study Halton Region

Dear

On behalf of Halton Region, we would like to thank you for attending the Public Information Centre (PIC) for the above-noted study on June 17, 2015 and for providing your comments to the Project Team.

Your preference for Alternatives 1A or 1C has been noted. Alternative 1 (i.e. widening along existing Trafalgar Road) has been identified as the technically preferred alternative. The next phase of the project will focus on the preliminary design of Alternative 1 and associated mitigation measures. The right-in right-out movement at Stewarttown Road is being considered under Alternative 1C only. Left-turn access to Stewarttown Road under this alternative would be provided via a 'service road' concept along the existing Trafalgar Road alignment accessed from a signalized intersection at 17 Side Road. Alternatives 1A and 1B would provide access via a signalized intersection at the existing north access to Stewarttown Road instead. If you are interested in further details regarding these access options, please feel free to contact the Project Team for further information.

Thank you for your interest in the Trafalgar Road Class EA Study. Should you have further questions, please feel free to contact the undersigned at 905-823-8500 or ahmedn@mmm.ca.

Yours truly, MMM Group Limited

Neil Ahmed, P.Eng. Project Manager

MAAL



Trafalgar Road (Regional Road 3) Transportation Corridor Improvements Steeles Avenue (Regional Road 8) to Highway 7 Class Environmental Assessment Study Rec

Received at PIC#2 June 17, 2015

Public Consultation Centre #2
Wednesday, June 17, 2015
Mold Masters SportsPlex, 221 Guelph Street, Halton Hills

COMMENT SHEET

COMMENTS					
HMM.					
	(a	07	(c		
	dont	like	the	21.~	
		int	ersecti	n light	out
			@	Stewn	Hown
lace your completed comment she	et in the box pro	vided or return l	oy Friday, July 3, 2	015 to:	
r. Neil Ahmed, P. Eng., Project Ma MM Group 655 North Sheridan Way					
ississauga, Ontario L5K 2P8 hone: 905-823-8500 ax: 905-823-8503					
mail: AhmedN@mmm.ca					
LEASE PRINT					
address:					
				Postal Code:	



2655 North Sheridan Way, Suite 300 Mississauga, ON Canada L5K 2P8 t: 905.823.8500 | f: 905.823.8503

www.mmmgrouplimited.com

August 20, 2015



Re: Trafalgar Road (Regional Road 3) Transportation Corridor Improvements Steeles Avenue (Regional Road 8) to Highway 7 Class Environmental Assessment Study Halton Region

Dear

On behalf of Halton Region, we would like to thank you for attending the Public Information Centre (PIC) for the above-noted study on June 17, 2015 and for providing your comments to the Project Team.

Your preference for Alternatives 1A, 1B, or 1C has been noted. Alternative 1 (i.e. widening along existing Trafalgar Road) has been identified as the technically preferred alternative. The next phase of the project will focus on refinements to the alternatives, selecting a preference from Alternatives 1A, 1B and 1C, preliminary design and associated mitigation measures. The concern you have expressed related to the 17 Side Road connection through Trafalgar Sports Park under Alternative 1B has been noted.

Thank you for your interest in the Trafalgar Road Class EA Study. Should you have further questions, please feel free to contact the undersigned at 905-823-8500 or ahmedn@mmm.ca.

Yours truly, MMM Group Limited

Neil Ahmed, P.Eng. Project Manager



Trafalgar Road (Regional Road 3) Transportation Corridor Improvements Steeles Avenue (Regional Road 8) to Highway 7 Class Environmental Assessment Study

Received at PIC#2 June 17, 2015

Public Consultation Centre #2
Wednesday, June 17, 2015
Mold Masters SportsPlex, 221 Guelph Street, Halton Hills

COMMENT SHEET

COMMENTS

of all the options presen	led 14 1B 0	r IC would	he aretarred
0 / 11/1 /1/1	7,11		the the
Keasons for that would b	the same	os expressed	by me stuci
fields of the three #1	1	iveness to in	ests, rivers and
THE COLUMN THE THE TENTE	ptions, conce		70. B
running of east bound 17 si	le road many	1 Total Sales	Alle Bay Velk
north to connect to Tr	talgar Rd.	All the trole	6 Traffic would
have to turn right onto	Trafolgar Ad	and then s	ome would train
to turn left onto Maple	to get to	he cost side	of Halton.
	,		
Place your completed comment sheet in the box pro	ided or return by Friday	July 3, 2015 to:	
Theory your completion definition street in the box pro	idea or retain by r many,	, .,	
Mr. Neil Ahmed, P. Eng., Project Manager			
MMM Group			
2655 North Sheridan Way			
Mississauga, Ontario L5K 2P8			
Phone: 905-823-8500			
Fax: 905-823-8503			
Email: AhmedN@mmm.ca			
PLEASE PRINT			
Name:			
Address:			
-			
111 (111)			



MMM Group Limited 2655 North Sheridan Way, Suite 300

Mississauga, ON Canada L5K 2P8 t: 905.823.8500 | f: 905.823.8503

Halton Region

www.mmmgrouplimited.com

August 20, 2015

Re: Trafalgar Road (Regional Road 3) Transportation Corridor Improvements Steeles Avenue (Regional Road 8) to Highway 7 Class Environmental Assessment Study

On behalf of Halton Region, we would like to thank you for attending the Public Information Centre (PIC) for the above-noted study on June 17, 2015 and for providing your comments to the Project Team.

Your preference for Alternative 1B has been noted. Alternative 1 (i.e. widening along existing Trafalgar Road) has been identified as the technically preferred alternative, and the next phase of the project will focus on the preliminary design of Alternatives 1A, 1B, and 1C and associated mitigation measures. As per the Halton Region Roads Capital Projects budget, construction is tentatively planned to begin in 2019/2020, though work on the rail grade separations or other structures may begin earlier. Halton Region plans to maintain road traffic and rail operations during construction. The next phase of the project will focus on the preliminary design of Alternative 1 and associated mitigation measures. If you are interested in further details regarding the aforementioned analysis and evaluation please feel free to contact the Project Team for further information.

Thank you for your interest in the Trafalgar Road Class EA Study. Should you have further questions, please feel free to contact the undersigned at 905-823-8500 or ahmedn@mmm.ca.

Yours truly, MMM Group Limited

Neil Ahmed, P.Eng. Project Manager

MARLI



Trafalgar Road (Regional Road 3) Transportation Corridor Improvements Steeles Avenue (Regional Road 8) to Highway 7 Class Environmental Assessment Study

Received at PIC#2 June 17, 2015

Public Consultation Centre #2
Wednesday, June 17, 2015
Mold Masters SportsPlex, 221 Guelph Street, Halton Hills

COMMENT SHEET

COMMENTS
alternative 1B is my clear choice & am
delated to see that a natte reperstron is include
delated to see that a gratte seguestern is included
en 1AB, 4C. I would like to see an earlier
Sterling Sate Treffic will libely seeme much
work in the sleyt 5 years,
An't count on Hellen Will Drive leconing
very good at fighting and Hellon Hell deese
her day bad sight lines! Hellow Hell Deise
Thouloo for the cloudy of your presentations
- There is the certify of your freeze
D
Place your completed comment sheet in the box provided or return by Friday, July 3, 2015 to:
Mr. Neil Ahmed, P. Eng., Project Manager
MMM Group
2655 North Sheridan Way
Mississauga, Ontario L5K 2P8
Phone: 905-823-8500
Fax: 905-823-8503
Email: AhmedN@mmm.ca
PLEASE PRINT
Name:
Address:



Trafalgar Road (Regional Road 3) Transportation Corridor Improvements Steeles Avenue (Regional Road 8) to Highway 7 Class Environmental Assessment Study

Received at PIC#2 June 17, 2015

Public Consultation Centre #2 Wednesday, June 17, 2015 Mold Masters SportsPlex, 221 Guelph Street, Halton Hills

COMMENT SHEET

COMMENTS

. 14 or 1c Sev	m BEST SOLUTION
GOLF COUNSE RE-DESIGN	U MAY BE REQUIRED BUT
IN MY OPINION BETTER	TO THE INTO account Resident
socio- economic impo	et (ie homes) than
golf course	
- UPMOST SONSITIVITY TO A	VATURAL ENVIRONMENT SHOULD
BE B A MIONTY (ie	CREEKS). & STEWART TOWN CASEK. (MILL POND CREEK).
	(MILL POND CREOK).
- GOLF COURSE 15 NOT A NA	THAT ENVIRONMENT -IT IS
A SIMULATED ONS - HOW	NEVER THERE AND NATURAL
JEH CROSUS THROUGHOUT	THE ALEA.
_	
Place your completed comment sheet in the box provided or	return by Friday, July 3, 2015 to:
Mr. Neil Ahmed, P. Eng., Project Manager	
VIMM Group	
2655 North Sheridan Way	
Mississauga, Ontario L5K 2P8 Phone: 905-823-8500	
Fax: 905-823-8503	
Email: AhmedN@mmm.ca	
PLEASE PRINT	
Name:	
Address:	
	Postal Code:



2655 North Sheridan Way, Suite 300 Mississauga, ON Canada L5K 2P8 1: 905.823.8500 | f: 905.823.8503

www.mmmgrouplimited.com

August 20, 2015



Re: Trafalgar Road (Regional Road 3) Transportation Corridor Improvements Steeles Avenue (Regional Road 8) to Highway 7 Class Environmental Assessment Study Halton Region

Dear

On behalf of Halton Region, we would like to thank you for attending the Public Information Centre (PIC) for the above-noted study on June 17, 2015 and for providing your comments to the Project Team.

The preliminary plan of the preferred alternative is being refined based on comments received at the Public Information Centre and will be presented during the next phase of the study. Meetings with individual property owners will be arranged to discuss the proposed improvements on the Trafalgar Road corridor on a case by case basis. You will be contacted in the near future.

Thank you for your interest in the Trafalgar Road Class EA Study. Should you have further questions, please feel free to contact the undersigned at 905-823-8500 or ahmedn@mmm.ca.

Yours truly, MMM Group Limited

Neil Ahmed, P.Eng. Project Manager

MARLI



Received at PIC#2
June 17, 2015

Public Consultation Centre #2
Wednesday, June 17, 2015
Mold Masters SportsPlex, 221 Guelph Street, Halton Hills

COMMENT SHEET

Close to my house, Would the region pays for having the house moved for the base on the late to the la	COMMENTS
Place your completed comment sheet in the box provided or return by Friday, July 3, 2015 to: Mr. Neil Ahmed, P. Eng., Project Manager MMM Group 2655 North Sheridan Way Mississauya, Ontario LSK 2P8 Phone: 905-823-8503 Email: AhmedN@mmm.ca PLEASE PRINT Name:	One option would put the road very
Place your completed comment sheet in the box provided or return by Friday, July 3, 2015 to: Mr. Neil Ahmed, P. Eng., Project Manager MMM Group 2655 North Sheridan Way Mississauya, Ontario LSK 2P8 Phone: 905-823-8503 Email: AhmedN@mmm.ca PLEASE PRINT Name:	close to my house, Would the region pair
Place your completed comment sheet in the box provided or return by Friday, July 3, 2015 to: Mr. Neil Ahmed, P. Eng., Project Manager MMM Group 2855 North Sheridan Way Mississauga, Ontario L5K 2P8 Phone: 905-823-8503 Email: AhmedN@mmm.ca PLEASE PRINT Name:	I having the house on made by the hack
Place your completed comment sheet in the box provided or return by Friday, July 3, 2015 to: Mr. Neil Ahmed, P. Eng., Project Manager MMM Group 2855 North Sheridan Way Mississauga, Ontario L5K 2P8 Phone: 905-823-8503 Email: AhmedN@mmm.ca PLEASE PRINT Name:	on the lat? The lat in about 500 least day
Mr. Neil Ahmed, P. Eng., Project Manager MMM Group 2655 North Sheridan Way Mississauga, Ontario L5K 2P8 Phone: 905-823-8500 Fax: 905-823-8503 Email: AhmedN@mmm.ca PLEASE PRINT Name:	The said of the sa
Mr. Neil Ahmed, P. Eng., Project Manager MMM Group 2655 North Sheridan Way Mississauga, Ontario L5K 2P8 Phone: 905-823-8500 Fax: 905-823-8503 Email: AhmedN@mmm.ca PLEASE PRINT Name:	
Mr. Neil Ahmed, P. Eng., Project Manager MMM Group 2655 North Sheridan Way Mississauga, Ontario L5K 2P8 Phone: 905-823-8500 Fax: 905-823-8503 Email: AhmedN@mmm.ca PLEASE PRINT Name:	
Mr. Neil Ahmed, P. Eng., Project Manager MMM Group 2655 North Sheridan Way Mississauga, Ontario L5K 2P8 Phone: 905-823-8500 Fax: 905-823-8503 Email: AhmedN@mmm.ca PLEASE PRINT Name:	
Mr. Neil Ahmed, P. Eng., Project Manager MMM Group 2655 North Sheridan Way Mississauga, Ontario L5K 2P8 Phone: 905-823-8500 Fax: 905-823-8503 Email: AhmedN@mmm.ca PLEASE PRINT Name:	
Mr. Neil Ahmed, P. Eng., Project Manager MMM Group 2655 North Sheridan Way Mississauga, Ontario L5K 2P8 Phone: 905-823-8500 Fax: 905-823-8503 Email: AhmedN@mmm.ca PLEASE PRINT Name:	
Mr. Neil Ahmed, P. Eng., Project Manager MMM Group 2655 North Sheridan Way Mississauga, Ontario L5K 2P8 Phone: 905-823-8500 Fax: 905-823-8503 Email: AhmedN@mmm.ca PLEASE PRINT Name:	
Mr. Neil Ahmed, P. Eng., Project Manager MMM Group 2655 North Sheridan Way Mississauga, Ontario L5K 2P8 Phone: 905-823-8500 Fax: 905-823-8503 Email: AhmedN@mmm.ca PLEASE PRINT Name:	
Mr. Neil Ahmed, P. Eng., Project Manager MMM Group 2655 North Sheridan Way Mississauga, Ontario L5K 2P8 Phone: 905-823-8500 Fax: 905-823-8503 Email: AhmedN@mmm.ca PLEASE PRINT Name:	
Mr. Neil Ahmed, P. Eng., Project Manager MMM Group 2655 North Sheridan Way Mississauga, Ontario L5K 2P8 Phone: 905-823-8500 Fax: 905-823-8503 Email: AhmedN@mmm.ca PLEASE PRINT Name:	
Mr. Neil Ahmed, P. Eng., Project Manager MMM Group 2655 North Sheridan Way Mississauga, Ontario L5K 2P8 Phone: 905-823-8500 Fax: 905-823-8503 Email: AhmedN@mmm.ca PLEASE PRINT Name:	
Mr. Neil Ahmed, P. Eng., Project Manager MMM Group 2655 North Sheridan Way Mississauga, Ontario L5K 2P8 Phone: 905-823-8500 Fax: 905-823-8503 Email: AhmedN@mmm.ca PLEASE PRINT Name:	
Mr. Neil Ahmed, P. Eng., Project Manager MMM Group 2655 North Sheridan Way Mississauga, Ontario L5K 2P8 Phone: 905-823-8500 Fax: 905-823-8503 Email: AhmedN@mmm.ca PLEASE PRINT Name:	
Mr. Neil Ahmed, P. Eng., Project Manager MMM Group 2655 North Sheridan Way Mississauga, Ontario L5K 2P8 Phone: 905-823-8500 Fax: 905-823-8503 Email: AhmedN@mmm.ca PLEASE PRINT Name:	
Mr. Neil Ahmed, P. Eng., Project Manager MMM Group 2655 North Sheridan Way Mississauga, Ontario L5K 2P8 Phone: 905-823-8500 Fax: 905-823-8503 Email: AhmedN@mmm.ca PLEASE PRINT Name:	
Mr. Neil Ahmed, P. Eng., Project Manager MMM Group 2655 North Sheridan Way Mississauga, Ontario L5K 2P8 Phone: 905-823-8500 Fax: 905-823-8503 Email: AhmedN@mmm.ca PLEASE PRINT Name:	
Mr. Neil Ahmed, P. Eng., Project Manager MMM Group 2655 North Sheridan Way Mississauga, Ontario L5K 2P8 Phone: 905-823-8500 Fax: 905-823-8503 Email: AhmedN@mmm.ca PLEASE PRINT Name:	
Mr. Neil Ahmed, P. Eng., Project Manager MMM Group 2655 North Sheridan Way Mississauga, Ontario L5K 2P8 Phone: 905-823-8500 Fax: 905-823-8503 Email: AhmedN@mmm.ca PLEASE PRINT Name:	
Mr. Neil Ahmed, P. Eng., Project Manager MMM Group 2655 North Sheridan Way Mississauga, Ontario L5K 2P8 Phone: 905-823-8500 Fax: 905-823-8503 Email: AhmedN@mmm.ca PLEASE PRINT Name:	
Mr. Neil Ahmed, P. Eng., Project Manager MMM Group 2655 North Sheridan Way Mississauga, Ontario L5K 2P8 Phone: 905-823-8500 Fax: 905-823-8503 Email: AhmedN@mmm.ca PLEASE PRINT Name:	
Mr. Neil Ahmed, P. Eng., Project Manager MMM Group 2655 North Sheridan Way Mississauga, Ontario L5K 2P8 Phone: 905-823-8500 Fax: 905-823-8503 Email: AhmedN@mmm.ca PLEASE PRINT Name:	
Mr. Neil Ahmed, P. Eng., Project Manager MMM Group 2655 North Sheridan Way Mississauga, Ontario L5K 2P8 Phone: 905-823-8500 Fax: 905-823-8503 Email: AhmedN@mmm.ca PLEASE PRINT Name:	
Mr. Neil Ahmed, P. Eng., Project Manager MMM Group 2655 North Sheridan Way Mississauga, Ontario L5K 2P8 Phone: 905-823-8500 Fax: 905-823-8503 Email: AhmedN@mmm.ca PLEASE PRINT Name:	
Mr. Neil Ahmed, P. Eng., Project Manager MMM Group 2655 North Sheridan Way Mississauga, Ontario L5K 2P8 Phone: 905-823-8500 Fax: 905-823-8503 Email: AhmedN@mmm.ca PLEASE PRINT Name:	
Mr. Neil Ahmed, P. Eng., Project Manager MMM Group 2655 North Sheridan Way Mississauga, Ontario L5K 2P8 Phone: 905-823-8500 Fax: 905-823-8503 Email: AhmedN@mmm.ca PLEASE PRINT Name:	
Mr. Neil Ahmed, P. Eng., Project Manager MMM Group 2655 North Sheridan Way Mississauga, Ontario L5K 2P8 Phone: 905-823-8500 Fax: 905-823-8503 Email: AhmedN@mmm.ca PLEASE PRINT Name:	
Mr. Neil Ahmed, P. Eng., Project Manager MMM Group 2655 North Sheridan Way Mississauga, Ontario L5K 2P8 Phone: 905-823-8500 Fax: 905-823-8503 Email: AhmedN@mmm.ca PLEASE PRINT Name:	
Mr. Neil Ahmed, P. Eng., Project Manager MMM Group 2655 North Sheridan Way Mississauga, Ontario L5K 2P8 Phone: 905-823-8500 Fax: 905-823-8503 Email: AhmedN@mmm.ca PLEASE PRINT Name:	Place your completed comment sheet in the box provided or return by Friday, July 3, 2015 to:
MMM Group 2655 North Sheridan Way Mississauga, Ontario L5K 2P8 Phone: 905-823-8500 Fax: 905-823-8503 Email: AhmedN@mmm.ca PLEASE PRINT Name:	i labo jour companie communication in the son promote or retaining i many or a con-
MMM Group 2655 North Sheridan Way Mississauga, Ontario L5K 2P8 Phone: 905-823-8500 Fax: 905-823-8503 Email: AhmedN@mmm.ca PLEASE PRINT Name:	M. M. J. D. E Bullet Manage
2655 North Sheridan Way Mississauga, Ontario L5K 2P8 Phone: 905-823-8500 Fax: 905-823-8503 Email: AhmedN@mmm.ca PLEASE PRINT Name:	
Mississauga, Ontario L5K 2P8 Phone: 905-823-8500 Fax: 905-823-8503 Email: AhmedN@mmm.ca PLEASE PRINT Name:	
Phone: 905-823-8500 Fax: 905-823-8503 Email: AhmedN@mmm.ca PLEASE PRINT Name:	
Fax: 905-823-8503 Email: AhmedN@mmm.ca PLEASE PRINT Name:	
PLEASE PRINT Name:	
PLEASE PRINT Name:	
Name:	
Name:	
	PLEASE PRINT
	Name:
Address:	
	Address:



2655 North Sheridan Way, Suite 300 Mississauga, ON Canada L5K 2P8 t: 905.823.8500 | f: 905.823.8503

www.mmmgrouplimited.com

August 20, 2015



Re: Trafalgar Road (Regional Road 3) Transportation Corridor Improvements Steeles Avenue (Regional Road 8) to Highway 7 Class Environmental Assessment Study Halton Region

Dear

On behalf of Halton Region, we would like to thank you for attending the Public Information Centre (PIC) for the above-noted study on June 17, 2015 and for providing your comments to the Project Team.

Your preference for Alternatives 2 and 3 has been noted. While Alternatives 2 and 3 as bypass corridors would have fewer residential impacts, the analysis and evaluation completed took into consideration a variety of factors related to socio-economic environment, cultural environment, natural environment, transportation, as well as cost and constructability. The analysis and evaluation was carried out based on input from specialists in the respective areas and have been reviewed with relevant technical agencies. It is recognized that all the alignment alternatives being considered would have varying degrees of impacts associated with each factor group; however the preferred alternative was selected based on the best balance amongst all the factor groups. Alternative 1 (i.e. widening along existing Trafalgar Road) has been identified as the technically preferred alternative. The longterm costs associated with maintaining an additional roadway under Alternatives 2 and 3 would be a more costly approach. The next phase of the project will focus on refinements to the plan, selection of a preference from Alternatives 1A, 1B or 1C and the preliminary design of that alternative and associated mitigation measures to accommodate some of the community impacts that it represents. The Project Team will be working closely with owners of impacted properties to design changes including property access. There will also be a significant effort to stage construction to minimize impacts and to retain safe and convenient access throughout the community. If you are interested in further details regarding the aforementioned analysis, financial considerations and other aspects of the evaluation please feel free to contact the Project Team for further information.

Thank you for your interest in the Trafalgar Road Class EA Study. Should you have further questions, please feel free to contact the undersigned at 905-823-8500 or ahmedn@mmm.ca.

Yours truly, MMM Group Limited

MAAL

Neil Ahmed, P.Eng. Project Manager



Received at PIC#2 June 17, 2015

Public Consultation Centre #2
Wednesday, June 17, 2015
Mold Masters SportsPlex, 221 Guelph Street, Halton Hills

COMMENT SHEET

Option I is going to change the landscape
Of Georgetour Forever. No longer will Trafalyar Cow
be a peaceful I lara Road, but a 4 lare boulever
Condering property, and causing years of head ache + Mison
Option 2+3 have linited inpact on the towns
Current makeup, allowing it to remain the way it is For
all to enjoy. I also feel that the financial burds of
midering the current road is not being taken into consideration
Fully. The Limiting access ways to current roads
will also More property valves, such as Stewart
tour Road now having limited access, Significantly devalving homes
along the Row. I just Geel that total Financial Impact
+ Legalities regarding Condening the properties are not being
Taken Fully into Consideration Place your completed comment sheet in the box provided or return by Friday, July 3, 2015 to:
Mr. Neil Ahmed, P. Eng., Project Manager MMM Group 2655 North Sheridan Way Mississauga, Ontario L5K 2P8 Phone: 905-823-8500 Fax: 905-823-8503
Email: AhmedN@mmm.ca
PLEASE P
Name:
Address:



2655 North Sheridan Way, Suite 300 Mississauga, ON Canada L5K 2P8 t: 905.823.8500 | f: 905.823.8503

www.mmmgrouplimited.com

August 20, 2015

Re: Trafalgar Road (Regional Road 3) Transportation Corridor Improvements Steeles Avenue (Regional Road 8) to Highway 7 Class Environmental Assessment Study Halton Region

Dear

On behalf of Halton Region, we would like to thank you for attending the Public Information Centre (PIC) for the above-noted study on June 17, 2015 and for providing your comments to the Project Team. We look forward to your participation in the upcoming study process. We have noted your contact details as provided.

Thank you for your interest in the Trafalgar Road Class EA Study. Should you have further questions, please feel free to contact the undersigned at 905-823-8500 or ahmedn@mmm.ca.

Yours truly, MMM Group Limited

Neil Ahmed, P.Eng. Project Manager



Received at PIC#2 June 17, 2015

Public Consultation Centre #2
Wednesday, June 17, 2015
Mold Masters SportsPlex, 221 Guelph Street, Halton Hills

COMMENT SHEET

WILL HAVE FURTHUR	CONTACT	WITH BOTH	ABOU
HERITAGE AND ENVI	RONMENT		
Place your completed comment sheet in the box pro	ovided or return by Friday,	July 3, 2015 to:	
Mr. Neil Ahmed, P. Eng., Project Manager MMM Group			
2655 North Sheridan Way			
Mississauga, Ontario L5K 2P8			
Phone: 905-823-8500			
Fax: 905-823-8503			
Email: AhmedN@mmm.ca			
PLEASE PRINT			
Name:			
Address:			
		Postal Code:	

Information will be collected in accordance with the Municipal Freedom of Information and Protection of Privacy Act. With the exception of personal

information, all comments will become part of the public record.



2655 North Sheridan Way, Suite 300 Mississauga, ON Canada L5K 2P8 t: 905.823.8500 | f: 905.823.8503

www.mmmgrouplimited.com

August 20, 2015



Re: Trafalgar Road (Regional Road 3) Transportation Corridor Improvements Steeles Avenue (Regional Road 8) to Highway 7
Class Environmental Assessment Study
Halton Region

Dear

On behalf of Halton Region, we would like to thank you for attending the Stakeholder Group Meeting on June 2, 2015 and the Public Information Centre (PIC) on June 17, 2015 for the above-noted study and for providing your comments to the Project Team via comment sheet at the PIC and via email on June 14, 2015.

Your preference for Alternatives 2 and 3 has been noted. While Alternatives 2 and 3 as bypass corridors would have fewer residential impacts, the analysis and evaluation completed took into consideration a variety of factors related to socio-economic environment, cultural environment, natural environment, transportation, as well as cost and constructability.

The features you noted in the comment sheet (i.e. St. John's Church, Stewarttown School, Golf Course, residents, and Devereaux House) were considered under socio-economic environment and cultural environment factors however there is also the consideration of potential unknown archaeological resources in the Black Creek valley of the new bypass alternatives, impacts to Devereaux Cemetery, Trafalgar Sports Park and active agricultural community and operations west of the urban area. Mitigation and avoidance is being planned to the extent possible in each of the sites you have noted, therefore retaining these features.

The analysis and evaluation was carried out based on input from specialists in the respective areas and have been reviewed with relevant technical agencies. It is recognized that all the alignment alternatives being considered would have varying degrees of impacts associated with each factor group; however the preferred alternative was selected based on the best balance amongst all the factor groups. Alternative 1 (i.e. widening along existing Trafalgar Road) has been identified as the technically preferred alternative. The long-term costs associated with maintaining an additional roadway under Alternatives 2 and 3 would be a more costly approach. The next phase of the project will focus on refinements to the plan, selection of a preference from Alternatives 1A, 1B or 1C and the preliminary design of that alternative and associated mitigation measures to accommodate some of the community impacts that it represents. The Project Team will be working closely with owners of impacted properties to design access schemes that work for them, the

community at large, and all users of the Trafalgar Road corridor. If you are interested in further details regarding the aforementioned analysis and evaluation please feel free to contact the Project Team for further information.

With respect to keeping a straight alignment for Alternative 1, we appreciate this intent however the only possible approaches to the underpass north of 17 Side Road / Maple Avenue are on a curve to accommodate a reasonable structural span over the road and to maintain connections with local roads in the area. Closer proximity of Trafalgar Road to the current alignment at 17 Side Road would otherwise result in very steep grades to tie all roads together. Typically, a grade separation crossing with a railway should be as close to a perpendicular angle as possible.

Thank you for your interest in the Trafalgar Road Class EA Study. Should you have further questions, please feel free to contact the undersigned at 905-823-8500 or ahmedn@mmm.ca.

Yours truly, MMM Group Limited

Neil Ahmed, P.Eng. Project Manager

MARLI

Stefan Sirianni

From:

Sent:

June-14-15 4:10 PM

To: Subject: Jeffery.reid@halton.ca; Neil Ahmed Class Env Assessment Study-Trafalgar

Gentlemen:

I attended the Stakeholder Group Meeting on Jun 2 and have a number of questions pertaining to the section from 15 Sideroad to Hwy 7:

- 1. A lot of information was presented on the options 1a, 1b and 1c with very little detail on options 2 and 3. Has there been no further study done on these alternatives other than to eliminate them?
- 2. Has the study included review of the Town of Halton Hills "Sustainable Halton" report or the "Places to Grow" study on land use densification study?
- 3. How do Alternatives 2 and 3 rank as "less preferred" from a cultural and socio-economic factor versus Alternative 1 as more preferred when Alternative 1 impacts a number of residents of Stewarttown, the town soccer field, the North Halton Golf Club, the St Johns Church and the Devereaux House while Alternatives 2 and 3 impact farmland and woodlots?
- 4. Does the Credit Valley Conservation Authority play a role in selection of the Alternatives, have they been contacted and if so, what is their response to the alternatives?
- 5. Is it appropriate to have selected a "preliminary preferred route" before all the considerations (including public meetings) have been completed?
- 6. Is there any possibility that Alternatives 2 or 3 will be considered or is the intent simply to deal with the problems associated with the preliminary preferred route selection?
- 7. Has consideration been given to construction of a single RR underpass at Maple and Trafalgar with an intersection with 17 SR on the North side of the tracks?
- 8. Have the Alternatives 1a-1c included comprehensive consideration of the three modes of traffic, local turning in all directions, commercial quarry traffic and commuter thoroughfare traffic as well as the increased local traffic that will occur with the development of high intensity housing in the Northwest corner of Trafalgar and Maple?

I would appreciate if these questions can be addressed at the Public Meeting on June 17.

Regards



Received at PIC#2 June 17, 2015

Public Consultation Centre #2
Wednesday, June 17, 2015
Mold Masters SportsPlex, 221 Guelph Street, Halton Hills

COMMENT SHEET

COMMENTS	WITH REFERENCE to 15 S.R. TI HWY 7
1.	I THINK THE PREFERRED OPTION 19,500
,	HAS SEEN CHOSEN PREMATURELY WITHOUT
	CONSIDERATION OF ALL THE IMPARTS
	- ST JOHNS CHUNCH
	- STEWARTTOUN SCHOOL
	- GOLF COURSE
	- RESIDENTS
	- DEVERENCE HOUSE
2.	TITHINK THE OPTIONS 2 AND 3 HAVE BEEN DISCARSED FOR UNSUBSTANTIAL
	BEEN DISCARSED FOR UNSUBSTANTIAL
	REABONS. THE ENVIRONMENTAL & FARMLAND
	impacts ALE important but NOT AS
	SIGNIFICANT AS THE COMMUNITY IMPACTS
	OF OPTION lastice
	109
3.	I STRONGLY LECOMMEND THAT SHOULD
	RO. SHOULD BE STEARCHT AT MAPLE AND AND RR UNDERPASS - TAKE AN EQUAL
	RD Suring BE STRAIGHT AT MAPLE AND
	AND RR UNDERPASS - TONE AN FOURE
	WINTH NEE FARM SIRE OF TRAKMICAL &
	WIDTH OFF EACH SIDE OF THATALGAR, & OPTION D - STEAMENT THROUGH
	City D STANGAT TENEST
P	to decrease the beautiful and
Place your comp	leted comment sheet in the box provided or return by Friday, July 3, 2015 to:
Mr. Neil Abmed	D. Son. Berinst Manager
MMM Group	P. Eng., Project Manager
2655 North Sheri	idan Way
Mississauga, On	
Phone: 905-823-	
Fax: 905-823-856 Email: AhmedNo	
Email: Anmediv	emmin.ca
PLEASE PRINT	
Name:	
Address:	
-	



2655 North Sheridan Way, Sulte 300 Mississauga, ON Canada L5K 2P8 t: 905.823.8500 | f: 905.823.8503

www.mmmgrouplimited.com

August 21, 2015



Re: Trafalgar Road (Regional Road 3) Transportation Corridor Improvements Steeles Avenue (Regional Road 8) to Highway 7 Class Environmental Assessment Study Halton Region

Dear

On behalf of Halton Region, we would like to thank you for attending the Public Information Centre (PIC) for the above-noted study on June 17, 2015 and for providing your comments to the Project Team. We appreciate the detailed issues you identified.

A meeting with yourself and other representatives at the Club at Halton North was held on June 25, 2015. The analysis and evaluation carried out for Alternatives 1A, 1B, 1C, 2 and 3 were discussed in some detail at the meeting. Meeting minutes were distributed on August 21, 2015. Future meetings will be arranged with the Club at Halton North representatives as the study progresses. Alternative 1 (i.e. widening along existing Trafalgar Road) has been identified as the technically preferred alternative. The next phase of the project will focus on refinements to the plan, selection of a preference from Alternatives 1A, 1B or 1C and the preliminary design of that alternative and associated mitigation measures to accommodate some of the community impacts that it represents.

It is the intent of the Project Team to address the concerns related to the golf course as the project moves into the next phase. We are hopeful that through further discussions between our team and your club representatives, we can achieve a balance of road improvements and full operation of the golf course into the future.

Thank you for your interest in the Trafalgar Road Class EA Study. Should you have further questions, please feel free to contact the undersigned at 905-823-8500 or ahmedn@mmm.ca.

Yours truly, MMM Group Limited

Neil Ahmed, P.Eng. Project Manager

MARLI



Received at PIC#2
June 17, 2015

Public Consultation Centre #2
Wednesday, June 17, 2015
Mold Masters SportsPlex, 221 Guelph Street, Halton Hills

COMMENT SHEET

6/11/15

CONTROL 1 IS NOT ARMANDED OFTEN FOR CONTROL AND STANDINGTON ON THE CONTROL AND STANDINGTON FOR KINGE THAT OF THE CONTROL AND CONTROL A		6111.12
THE COLORS AND STANDARD AND THE EMPACE TO AREA COUNTY OF THE COUNTY OF T	COMMENTS	
COMMUNICATION OF THE COURSE. AND SPANOWASTING COMMUNICATION OF THE COURSE HAS BODD AND TOF THE FLAT WILL BE THAN BODD AND THE COURSE. EXPANOPALITIES TO POSTITUTE TO COURSE. SPANOATIVE TO OPERATE AS A COURSE. SPANOATIVE TO OPERATE AS A COURSE. SPANOATIVE TO OPERATE AS A COURSE. SPANOATIVE OF DELLE HADE TO THE STATE PROPERTY IN COURSE. SPANOATIVE AS TO THE COURSE. THE STATE PROPERTY IN COURSE. SPANOATIVE AS TO THE COURSE. THE COURSE AND THE COURSE AND THE COURSE. THE COURSE AND THE COURSE AN	OFFER	1 IS NOT A REMOMBLE OFFERN FOR
FARSE OF THE COMMUNITY FOR MORE THAN 60 YEARS. EXPROPARATION AND GOLF COURSE PROPARATION WELL EXPROPARATION AND GOLF COURSE. STAROP NEATTON WELL EXPROPARATION OF COURSE. STAROP NEATTON WELL HADE TO THANK TO FOR THE PROPARATION OPTIME AS CONTARDATION ASSOCIATION OPTIME COMMUNITY OF OUTSIDE TO THANK THE COMMUNITY DESTRICTS AND THE COURSE. I STANDED OPPOSE YOUR ASSOCIATION AND OPTIME IN THE COURSE OF THE COURSE. I STANDED OPPOSE YOUR ASSOCIATION AND OPTIME OF THE COURSE OF THE CO	CONTRACE	LIFEW CIEVEN THE SMART TO AREA
FARSE OF THE COMMUNITY FOR MORE THAN 60 YEARS. EXPROPARATION AND GOLF COURSE PROPARATION WELL EXPROPARATION AND GOLF COURSE. STAROPATATION WELL FROM CONTROL AND COURSE. STAROPATATION WELL HADE TO THANK TO FORWARD TO THE PROPARATION OPTIONS AS CONTROL AND THE COURSE. TAMBLE COMMUNITY DITTY THE LEAST THANK THE COMMUNITY PETALOGES AND THE COURSE. TO STANDARD OPPOSE YOUR ADDROVABILITY AND OPTION 1 PLACE YOUR COMPLETE MANAGER MMM Group 655 North Sheridan Way Mississauga, Ontario LSK 2P8 hone: 905-823-8500 ina; Ahmed N@mmm.ca PLEASE PRINT Jame: CLEASE PRINT Jame:	EFFECTER	AND THE CLOSE COURSE, MID STRADUNATION
FARSE OF THE CHAMBUSTY FOR MORE THAN 60 YEARS. ETPROPRIETE TO POSSIBLE TO CONTINUE TO OPERATE AS A COLF COURSE. EXPROPRIETOR WILL HAVE TO TOCATED AS A COLF COURSE. EXPROPRIETOR WILL HAVE TO THE CONTINUE PROPRIETOR OF OTTEN A STORETH TO THE CONTINUE PROPRIETOR OF OTTEN A STORETH THE COMMUNITY DITTY THE LEAST THANK THE COURSE. OPTION 1 Place your completed comment sheet in the box provided or return by Friday, July 3, 2015 to: Mr. Neil Ahmed, P. Eng., Project Manager MMM Group 655 North Sheridan Way MSSISSIANUR, ONTARIO LESS 2P8 Phone: 905-823-8500 ina: 05-823-8500 ina: 05-823-8500 ina: 1. AhmedN@mmm.ca	Communication	POLE COURSE HAS ARROW AND THE
EXPADRATION MY COLF COURSE PROPERTY WILL EXPADRATION OF OPERATION OF CONTROL WILL HAVE TO TACABLE THE BATTALE PROPERTY WILL THE CONSCIOUNT OF OPERATION AS A CONSTRUCTION OF OPERATION OPERATION OF OPERATION OF OPERATION OF OPERATION OF OPERATION OPPORTMENT OPERATION OPERATION OPERATION OPERATION OPPORTMENT OPE		
ETPAOPENTE TO POSSITATION TO CONTINUE TO OPERATE TO POSSITATION TO CONTINUE TO OPERATE AS A COAF COURSE. EXPAOPENTATION LITTLE PROPERTY IN THE CONTINUE TO THE STATE PROPERTY IN THE CONTINUE AS CONTINUE TO THE STATE OPERATION ASSEMBLY TO THE CONTINUE TO THE LEAST THAT THE COMMUNITY PASTATIONS AND THE COAF COURSE. TO MANUALTY THE LEAST THAT THE COMMUNITY PASTATIONS AND THE COAF COURSE. TO STANK OPPOSE YOUR ASSEMBLY OPPOSE YOUR ASSEMBLY OPPOSE TO STANK OPPOSE T		
OPERATE AS A CORF COURSE. EXPROPRIATION WILL HAVE TO THOMBE THE DITTAL PROPERTY IN THE CONTROL OF OPERATE AS A SCORE AND A SCORE CONTROL OF OPERATE AND A SCORE CONTROL OF OPERATE AND A SCORE CONTROL OF OPERATE AND THE CONTROL OF OPERATE AND THE CONTROL OPPOSE TO AND THE COURSE. JOHN OF THE CONTROL OF OPERATE AND THE COURSE. JOHN OF THE COURSE TO AND THE COURSE TO AND THE COURSE. JOHN OF THE COURSE TO AND THE CO		
OPERATE AS A COLF COURSE. EXPROPRIATION WILL HAVE TO THOUGH THE DITTALE PROPERTY IN SERVING A CONSTANTANT A STORTER TO THE CONTINUE OF THE LEAST THACE THE COMMINITY RESTAURCES AND THE COURSE. I STORTEN OPPOSE YOUR ASSOCIATION OF THE LEAST THACE OPTION 1 PLACE YOUR COmpleted comment sheet in the box provided or return by Friday, July 3, 2015 to: Mr. Neil Ahmed, P. Eng., Project Manager MMM Group 655 North Sheridan Way Massissauga, Ontario L5K 2P8 Phone: 905-823-8500 Israil: AhmedN@mmm.ca		
HADE TO TUCHDE THE BUTTAL PROPERTY IN THE CONSTRUCTIONS OF OPTION I SOFTON AS CONSTRUCTION ASSOCIATION ASSOCIATION COMMUNITY WITH THE LEAST THAT THE COMMUNITY WITH LEAST THAT COMM		
Place your completed comment sheet in the box provided or return by Friday, July 3, 2015 to: Wr. Neil Ahmed, P. Eng., Project Manager Will Mississaya, Ontario LSK 2P8 Place: 905-823-8500 Frace: 905-823-8503 Email: AhmedN@mmm.ca		
SSRIOS AS CONSTANCINO DE TO SOLO STANCINO DE TONO DE T		
TAMPLE COMMANDED TO AND THE WASH THE COMMUNITY ASTABLES AND THE CORSE. TO STANKED OPPOSE YOUR ASSAURANCE AND OPTION 1 Place your completed comment sheet in the box provided or return by Friday, July 3, 2015 to: Ar. Neil Ahmed, P. Eng., Project Manager MMM Group 1655 North Sheridan Way 1865 North Sheridan Way 1866 North Sheridan Way 1866 North Sheridan Way 1866 North Sheridan Way 1867 North Sheridan Way 1868 North Sheridan Way 1869		
Place your completed comment sheet in the box provided or return by Friday, July 3, 2015 to: Arr. Neil Ahmed, P. Eng., Project Manager MMM Group 1855 North Sheridan Way 1865 North Sheridan Way 1866 North Sheridan Way 1866 North Sheridan Way 1866 North Sheridan Way 1867 North Sheridan Way 1868 North Sheridan Way 1868 North Sheridan Way 1868 North Sheridan Way 1869 North Sheridan Way 1860 North Sheridan Way		
Community ASTATINGS AND THE CORSE. I STATE OFFOSE YOR ASTATING THAT Place your completed comment sheet in the box provided or return by Friday, July 3, 2015 to: Ar. Neil Ahmed, P. Eng., Project Manager MMM Group Alississauga, Ontario L5K 2P8 Phone: 905-823-8503 Email: AhmedN@mmm.ca	OPTIONS	2 & 3 TO MATRICATURA A STONEFICANT
Place your completed comment sheet in the box provided or return by Friday, July 3, 2015 to: Mr. Neil Ahmed, P. Eng., Project Manager MMM Group Alississauga, Ontario L5K 2P8 Phone: 905-823-8503 Email: AhmedN@mmm.ca	TANFFE	- CORREDUR TO AND THROUGH THE
Place your completed comment sheet in the box provided or return by Friday, July 3, 2015 to: Ar. Neil Ahmed, P. Eng., Project Manager MMM Group 655 North Sheridan Way Aississauga, Ontario L5K 2P8 Phone: 905-823-8500 iza: 905-823-8503 izmail: AhmedN@mmm.ca	commun	UTIN LITTH THE LEAST TWANT THE
Place your completed comment sheet in the box provided or return by Friday, July 3, 2015 to: Ar. Neil Ahmed, P. Eng., Project Manager MMM Group 1655 North Sheridan Way 165sissauga, Ontario L5K 2P8 17hone: 905-823-8500 17ca: 905-823-8503 17ca: 905-823-8503 17ca: 905-823-8503 17ca: 905-823-8503	Commins	ITY RESTAULCES AND THE GOLF COURSE.
Place your completed comment sheet in the box provided or return by Friday, July 3, 2015 to: Ar. Neil Ahmed, P. Eng., Project Manager MMM Group 1655 North Sheridan Way 16ssissauga, Ontario L5K 2P8 1hone: 905-823-8500 12x: 905-823-8503 12mail: AhmedN@mmm.ca		
Place your completed comment sheet in the box provided or return by Friday, July 3, 2015 to: Ar. Neil Ahmed, P. Eng., Project Manager AMM Group 1655 North Sheridan Way		
Ar. Neil Ahmed, P. Eng., Project Manager MMM Group 2655 North Sheridan Way Aississauga, Ontario L5K 2P8 Phone: 905-823-8500 Fax: 905-823-8503 Email: AhmedN@mmm.ca	Or 1 and Co	-
Mr. Neil Ahmed, P. Eng., Project Manager MMM Group 2655 North Sheridan Way Mississauga, Ontario L5K 2P8 Phone: 905-823-8500 Fax: 905-823-8503 Email: AhmedN@mmm.ca		
Mr. Neil Ahmed, P. Eng., Project Manager MMM Group 2655 North Sheridan Way Mississauga, Ontario L5K 2P8 Phone: 905-823-8500 Fax: 905-823-8503 Email: AhmedN@mmm.ca		
Mr. Neil Ahmed, P. Eng., Project Manager MMM Group 2655 North Sheridan Way Mississauga, Ontario L5K 2P8 Phone: 905-823-8500 Fax: 905-823-8503 Email: AhmedN@mmm.ca		
Mr. Neil Ahmed, P. Eng., Project Manager MMM Group 2655 North Sheridan Way Mississauga, Ontario L5K 2P8 Phone: 905-823-8500 Fax: 905-823-8503 Email: AhmedN@mmm.ca		
Mr. Neil Ahmed, P. Eng., Project Manager MMM Group 2655 North Sheridan Way Mississauga, Ontario L5K 2P8 Phone: 905-823-8500 Fax: 905-823-8503 Email: AhmedN@mmm.ca		
Mr. Neil Ahmed, P. Eng., Project Manager MMM Group 2655 North Sheridan Way Mississauga, Ontario L5K 2P8 Phone: 905-823-8500 Fax: 905-823-8503 Email: AhmedN@mmm.ca		
Ar. Neil Ahmed, P. Eng., Project Manager MMM Group 2655 North Sheridan Way Aississauga, Ontario L5K 2P8 Phone: 905-823-8500 Fax: 905-823-8503 Email: AhmedN@mmm.ca		
Mr. Neil Ahmed, P. Eng., Project Manager MMM Group 2655 North Sheridan Way Mississauga, Ontario L5K 2P8 Phone: 905-823-8500 Fax: 905-823-8503 Email: AhmedN@mmm.ca		
Mr. Neil Ahmed, P. Eng., Project Manager MMM Group 2655 North Sheridan Way Mississauga, Ontario L5K 2P8 Phone: 905-823-8500 Fax: 905-823-8503 Email: AhmedN@mmm.ca		
Mr. Neil Ahmed, P. Eng., Project Manager MMM Group 2655 North Sheridan Way Mississauga, Ontario L5K 2P8 Phone: 905-823-8500 Fax: 905-823-8503 Email: AhmedN@mmm.ca		
MMM Group 2655 North Sheridan Way Mississauga, Ontario L5K 2P8 Phone: 905-823-8500 Fax: 905-823-8503 Email: AhmedN@mmm.ca	Place your completed com	ment sheet in the box provided or return by Friday, July 3, 2015 to:
MMM Group 2655 North Sheridan Way Mississauga, Ontario L5K 2P8 Phone: 905-823-8500 Fax: 905-823-8503 Email: AhmedN@mmm.ca		
2655 North Sheridan Way Mississauga, Ontario L5K 2P8 Phone: 905-823-8500 Fax: 905-823-8503 Email: AhmedN@mmm.ca		Project Manager
Mississauga, Ontario L5K 2P8 Phone: 905-823-8500 Fax: 905-823-8503 Email: AhmedN@mmm.ca PLEASE PRINT Name:	fr. Neil Ahmed, P. Eng., F	Tojou manago
Phone: 905-823-8500 Fax: 905-823-8503 Email: AhmedN@mmm.ca PLEASE PRINT Name:		
ax: 905-823-8503 Email: AhmedN@mmm.ca PLEASE PRINT Name:	MMM Group	
PLEASE PRINT	MMM Group 1655 North Sheridan Way Mississauga, Ontario L5K	
PLEASE PRINT Name:	MMM Group 1655 North Sheridan Way Mississauga, Ontario L5K Phone: 905-823-8500	
Name:	MMM Group 2655 North Sheridan Way Mississauga, Ontario L5K Phone: 905-823-8500 Fax: 905-823-8503	2P8
Name:	MMM Group 2655 North Sheridan Way Mississauga, Ontario L5K Phone: 905-823-8500 Fax: 905-823-8503	2P8
	MMM Group 1655 North Sheridan Way Mississauga, Ontario L5K Phone: 905-823-8500 Fax: 905-823-8503 Email: AhmedN@mmm.ca	2P8
Address:	MMM Group 2655 North Sheridan Way Mississauga, Ontario L5K Phone: 905-823-8500 Fax: 905-823-8503 Email: AhmedN@mmm.ca	2P8
	MMM Group 2655 North Sheridan Way Mississauga, Ontario L5K Phone: 905-823-8500 Fax: 905-823-8503 Email: AhmedN@mmm.ca	2P8



2655 North Sheridan Way, Suite 300 Mississauga, ON Canada L5K 2P8 t: 905.823.8500 | f: 905.823.8503

www.mmmgrouplimited.com

August 21, 2015

Kyle Stewart General Manager The Club at North Halton 363 Maple Avenue Georgetown, ON L7G 4S5

Re: Trafalgar Road (Regional Road 3) Transportation Corridor Improvements Steeles Avenue (Regional Road 8) to Highway 7 Class Environmental Assessment Study Halton Region

Dear Mr. Stewart.

On behalf of Halton Region, we would like to thank you for attending the Public Information Centre (PIC) for the above-noted study on June 17, 2015 and for providing your comments to the Project Team via comment sheet and letter to Mr. Simpson dated July 3, 2015.

A meeting with yourself and other representatives at the Club at Halton North was held on June 25, 2015. The analysis and evaluation carried out for Alternatives 1A, 1B, 1C, 2 and 3, as well as key concerns of the golf course were discussed at the meeting. Meeting minutes were distributed on August 21, 2015. Future meetings will be arranged with the Club at Halton North representatives as the study progresses. Alternative 1 (i.e. widening along existing Trafalgar Road) has been identified as the technically preferred alternative. The next phase of the project will focus on refinements to the plan, selection of a preference from Alternatives 1A, 1B or 1C and the preliminary design of that alternative and associated mitigation measures to accommodate some of the community impacts that it represents.

Thank you for your interest in the Trafalgar Road Class EA Study. Should you have further questions, please feel free to contact the undersigned at 905-823-8500 or ahmedn@mmm.ca.

Yours truly, MMM Group Limited

Neil Ahmed, P.Eng. Project Manager

MAAL



Received at PIC#2 June 17, 2015

Public Consultation Centre #2
Wednesday, June 17, 2015
Mold Masters SportsPlex, 221 Guelph Street, Halton Hills

COMMENT SHEET

MM	

The Club at North Halton continuing to operate as a golf course.
- Comprimise irrigation reservoir multimillion dollar
1)
· crucial to the sustainability of the quality of
· Six Million authon capacita reservoir
· Six Million gallon capacity reservoir · required by the Mox dud to permit to take w · No other Oviable reservoir options
· No other Oviable reservoir options
- Reason circum of land
- Expropriation of land Faccine and course to asserte as a 17 lale.
· Forcing golf course to operate as a 17 lole golf course equates to a full Expropriation
· Ochandina Mic on hole or
reducing par on hole number I needs to be
made up some where else?
· loss of pratice area
m Green m Bunkers
= Irrigation
The state of the s
- Playing areas
Place your completed comment sheet in the box provided or return by Friday, July 3, 2015 to: Mr. Neil Ahmed, P. Eng., Project Manager MMM Group Netting Netting
Place your completed comment sheet in the box provided or return by Friday, July 3, 2015 to:
Mr. Neil Ahmed, P. Eng., Project Manager
Mr. Neil Ahmed, P. Eng., Project Manager MMM Group 2655 North Sheridan Way Mississauga, Ontario L5K 2P8 Phone: 905-823-8500 Noise Noise
Mississauga, Ontario L5K 2P8 Royal Of llowance with our course designed
Phone: 905-823-8500 • Noise .
Plantin MAREL
Email: AhmedN@mmm.ca Water Nn-000
PLEASE PRINT
Name: Kyle Stewart (General Manager The Club at North Hatton)
Address: 363 Maple Aue.
Georgetown, ON Postal Code: L7G 455

Stefan Sirianni

From: Kyle Stewart < KStewart@nhgcc.ca>

Sent: July-03-15 1:25 PM **To:** Simpson, David

Cc: Reid, Jeffrey; Neil Ahmed; Barry Shama (barry.shama@gmail.com)

Subject: North Halton Golf & Country Club Limited letter regard the Trafalgar Road

Environmental Assessment Study

Attachments: Trafalgar Road Environmental Assessment Study and the implications to North Halton

Golf and Country Club Limited.pdf

Dear Mr. Simpson,

The Club at North Halton has been essential in the community of Halton Hills for nearly one hundred years. Cedar Crest was one of the first golf courses in the area dating back to 1916 with the founder J.A. Willoughby, the Club was compared with courses like Mississauga, St. Georges and Royal York. Cedar Crest was purchased in 1954 from the Willoughby family to form North Halton Golf and Country Club and shares were sold at five hundred one dollars each and would court an exclusive membership from the towns of Georgetown, Milton and Acton.

North Halton Golf and Country Club now employs roughly seventy Halton Hills residents disbursing just under two million dollars in employee wages annually. The Club is host to five hundred fifty golfing members, two hundred forty curling members, one hundred fifty social members and thousands of Halton Hills residents annually that support local charity and fundraising events. The Club has hosted national and provincial championships such as the Ontario Men's Amateur in 2014, the Women's PGA of Canada Championship in 2013, etc. and will be host many more in the future.

The Region of Halton is undertaking a study of the Trafalgar Road corridor improvement from Steeles Avenue through Georgetown to Highway 7. At the Stakeholder Meeting Number 3, drawings were presented showing plans and elevations of the proposed highway widening from 2 lanes to 4 lanes.

At the presentation on June 2 at Stakeholder Group Meeting 3, three variations were presented by the Halton Region planning department for widening Trafalgar Road and two options for a by-pass. The presentation indicated that the preliminary "preferred" route was to widen the existing Trafalgar road from 15 Side Road to Hwy 7 including three Railroad underpasses. No solution for dealing with Stewart town has been developed. No option was given for a widening of Trafalgar road all to the west to preserve North Halton's long standing business in the community.

The "preferred" considerations presented as 1A, 1B and 1C significantly impact North Halton's continuation, and in the Club's opinion will cause an absolute business loss:

- 1. The loss of land close to Trafalgar road imposes the threat of becoming a seventeen hole golf course that subsequently would render the golf course with a complete business loss.
- 2. The loss of land required for an irrigation reservoir will cause turf death affecting the quality of the golf course conditions.
 - a. Our "preferred" reservoir option located on the corner of Trafalgar Road and Maple Avenue will contain 6 million gallons of water storage. The other two on course options can store less than 3.8 million gallons and is not sufficient with our current irrigation system.
 - b. Further restrictions that are imminent from the Ministry of the Environment prove the other options are unmanageable for the future viability of the quality of the course.
 - c. The quality of the course retains and attracts members, tournaments, guests, etc. consequently causing an absolute business loss.
- 3. Any loss of land further inhibits course renovations such as lengthening the golf course, putting surface expansions, spacing from teeing areas and putting surfaces, new teeing areas and rerouting as required to continually improve the quality of the course.

- a. We need to protect our golf course ranking by lengthening the course due to the increasing distances the golf ball is flying. These considerations are in order to protect and/or continue to climb the ranks as one of Ontario's top 100 golf courses.
- 4. The loss of land being used as a practice area for the Club has been considered by our members as a very important tool to be expanded for their enjoyment of the course. This loss of practice area conversely will cause member dissatisfaction and may cause business loss.
- 5. The notification of the Trafalgar road study and the "preferred" plans in the local newspaper has caused dissention among our golfing members and will potentially limit the viability of selling to prospective members of the Club.
- 6. It appears that the evaluation of matters such as socio-economic environment and cultural environment were evaluated without the input of the local residents, business such as North Halton and possibly without the input of Halton Hills planning department or council members.
- 7. The preliminary preferred option has been selected before impact studies have been completed, including how to widen through Stewart town and North Halton Golf and Country Club. The intent is to address mitigation actions after the decision has been made.

In conclusion, it appears the planning department has decided to widen Trafalgar Road under plans 1A, 1B or 1C prior to a thorough and comprehensive evaluation of the impacts and with lack of comprehensive investigation of the alternatives.

This decision as planned will almost certainly cause North Halton Golf and Country Club an absolute business loss forcing the 100 year facility to wind up as a long standing business and corporation, and will eliminate an important social element of our community for its members, families and friends in addition to the loss of employment for more than seventy Halton Hills residents.

On behalf of the shareholders, members and their families of the North Halton community, we strongly oppose this plan and respectfully request that you seriously reconsider the various other options that will have no impact to this important and long-term element of our community.

cc by eMail:

Mr.Jeffrey Reid - The Regional Municipality of Halton,

Mr. Neil Ahmed - MMM Group Limited,

Mr. Barry Shama - Chairman to the Board of Directors for North Halton Golf and Country Club Limited

Warm regards,

Kyle Stewart | General Manager The Club at North Halton Phone: (905) 877-5236 Ext. 215 eMail: kstewart@nhgcc.ca www.northhaltongolf.com



The Club at North Halton is a premium private golf facility that values tee access, pristine conditions and exemplary service.

CONFIDENTIALITY NOTICE:

This e-mail message, including any attachments, is for the sole use of the intended recipient(s) and may contain confidential and privileged information. Any unauthorized review, use, disclosure or distribution is prohibited.



363 Maple Avenue West, Georgetown ON L7G 4S5

Wednesday, July 1, 2015

The Regional Municipality of Halton David Simpson Manager of Infrastructure Planning 1151 Bronte Road Oakville, Ontario Canada L6M3L1

Trafalgar Road Environmental Assessment Study and the implications to North Halton Golf and Country Club Limited (The Club at North Halton)

Dear Mr. Simpson,

The Club at North Halton has been essential in the community of Halton Hills for nearly one hundred years. Cedar Crest was one of the first golf courses in the area dating back to 1916 with the founder J.A. Willoughby, the Club was compared with courses like Mississauga, St. Georges and Royal York. Cedar Crest was purchased in 1954 from the Willoughby family to form North Halton Golf and Country Club and shares were sold at five hundred one dollars each and would court an exclusive membership from the towns of Georgetown, Milton and Acton.

North Halton Golf and Country Club now employs roughly seventy Halton Hills residents disbursing just under two million dollars in employee wages annually. The Club is host to five hundred fifty golfing members, two hundred forty curling members, one hundred fifty social members and thousands of Halton Hills residents annually that support local charity and fundraising events. The Club has hosted national and provincial championships such as the Ontario Men's Amateur in 2014, the Women's PGA of Canada Championship in 2013, etc. and will be host many more in the future.

The Region of Halton is undertaking a study of the Trafalgar Road corridor improvement from Steeles Avenue through Georgetown to Highway 7. At the Stakeholder Meeting Number 3, drawings were presented showing plans and elevations of the proposed highway widening from 2 lanes to 4 lanes.

At the presentation on June 2 at Stakeholder Group Meeting 3, three variations were presented by the Halton Region planning department for widening Trafalgar Road and two options for a by-pass. The presentation indicated that the preliminary "preferred" route was to widen the existing Trafalgar road from 15 Side Road to Hwy 7 including three Railroad underpasses. No solution for dealing with Stewart town has been developed. No option was given for a widening of Trafalgar road all to the west to preserve North Halton's long standing business in the community.

The "preferred" considerations presented as 1A, 1B and 1C significantly impact North Halton's continuation, and in the Club's opinion will cause an absolute business loss:

- 1. The loss of land close to Trafalgar road imposes the threat of becoming a seventeen hole golf course that subsequently would render the golf course with a complete business loss.
- 2. The loss of land required for an irrigation reservoir will cause turf death affecting the quality of the golf course conditions.
 - a. Our "preferred" reservoir option located on the corner of Trafalgar Road and Maple Avenue will contain 6 million gallons of water storage. The other two on course options can store less than 3.8 million gallons and is not sufficient with our current irrigation system.
 - b. Further restrictions that are imminent from the Ministry of the Environment prove the other options are unmanageable for the future viability of the quality of the course.

- The quality of the course retains and attracts members, tournaments, guests, etc. consequently causing an absolute business loss.
- Any loss of land further inhibits course renovations such as lengthening the golf course, putting surface expansions, spacing
 from teeing areas and putting surfaces, new teeing areas and rerouting as required to continually improve the quality of the
 course.
 - a. We need to protect our golf course ranking by lengthening the course due to the increasing distances the golf ball is flying. These considerations are in order to protect and/or continue to climb the ranks as one of Ontario's top 100 golf courses.
- 4. The loss of land being used as a practice area for the Club has been considered by our members as a very important tool to be expanded for their enjoyment of the course. This loss of practice area conversely will cause member dissatisfaction and may cause business loss.
- 5. The notification of the Trafalgar road study and the "preferred" plans in the local newspaper has caused dissention among our golfing members and will potentially limit the viability of selling to prospective members of the Club.
- 6. It appears that the evaluation of matters such as socio-economic environment and cultural environment were evaluated without the input of the local residents, business such as North Halton and possibly without the input of Halton Hills planning department or council members.
- 7. The preliminary preferred option has been selected before impact studies have been completed, including how to widen through Stewart town and North Halton Golf and Country Club. The intent is to address mitigation actions after the decision has been made.

In conclusion, it appears the planning department has decided to widen Trafalgar Road under plans 1A, 1B or 1C prior to a thorough and comprehensive evaluation of the impacts and with lack of comprehensive investigation of the alternatives.

This decision as planned will almost certainly cause North Halton Golf and Country Club an absolute business loss forcing the 100 year facility to wind up as a long standing business and corporation, and will eliminate an important social element of our community for it's members, families and friends in addition to the loss of employment for more than seventy Halton Hills residents.

On behalf of the shareholders, members and their families of the North Halton community, we strongly oppose this plan and respectfully request that you seriously reconsider the various other options that will have no impact to this important and long-term element of our community.

Regards,

Kyle Stewart General Manager North Halton Golf and Country Club Limited (The Club at North Halton) Phone: (905) 877-5236 Ext. 215

Phone: (905) 877-5236 Ext. 21: eMail: kstewart@nhgcc.ca

cc by eMail

Mr.Jeffrey Reid - The Regional Municipality of Halton,

Mr. Neil Ahmed – MMM Group Limited.

Mr. Barry Shama - Chairman to the Board of Directors for North Halton Golf and Country Club Limited



2655 North Sheridan Way, Suite 300 Mississauga, ON Canada L5K 2P8 t: 905.823.8500 | f: 905.823.8503

www.mmmgrouplimited.com

August 20, 2015



Re: Trafalgar Road (Regional Road 3) Transportation Corridor Improvements Steeles Avenue (Regional Road 8) to Highway 7 Class Environmental Assessment Study Halton Region

Dear

On behalf of Halton Region, we would like to thank you for attending the Public Information Centre (PIC) for the above-noted study on June 17, 2015 and for providing your comments to the Project Team.

Your preference for Alternative 1 has been noted. Alternative 1 (i.e. widening along existing Trafalgar Road) has been identified as the technically preferred alternative. The next phase of the project will focus on the preliminary design of Alternatives 1A, 1B, and 1C and associated mitigation measures.

Thank you for your interest in the Trafalgar Road Class EA Study. Should you have further questions, please feel free to contact the undersigned at 905-823-8500 or ahmedn@mmm.ca.

Yours truly, MMM Group Limited

Neil Ahmed, P.Eng. Project Manager

MAHLI



Received at PIC#2
June 17, 2015

Public Consultation Centre #2
Wednesday, June 17, 2015
Mold Masters SportsPlex, 221 Guelph Street, Halton Hills

COMMENT SHEET

COMMENTS Hy prefered option is "1" (segues of them). It will prese
lany pie
(exercise of them). It will mess
the agricultural land and
milde life.
Virture cip
Place your completed comment sheet in the box provided or return by Friday, July 3, 2015 to:
Mr. Neil Ahmed, P. Eng., Project Manager
MMM Group
2655 North Sheridan Way
Mississauga, Ontario L5K 2P8
Phone: 905-823-8500
Fax: 905-823-8503
Email: AhmedN@mmm.ca
PLEASE PRIN
APP. 12 (1997)
Name:
Address:



2655 North Sheridan Way, Suite 300 Mississauga, ON Canada LSK 2P8 t: 905.823.8500 | f: 905.823.8503

www.mmmgrouplimited.com

August 20, 2015



Re: Trafalgar Road (Regional Road 3) Transportation Corridor Improvements Steeles Avenue (Regional Road 8) to Highway 7 Class Environmental Assessment Study Halton Region

Dear

On behalf of Halton Region, we would like to thank you for attending the Public Information Centre (PIC) for the above-noted study on June 17, 2015 and for providing your comments to the Project Team.

Your preference for Alternatives 2 and 3 has been noted. While Alternatives 2 and 3 as bypass corridors would have fewer residential impacts, the analysis and evaluation completed for every alternative took into consideration a variety of factors related to socio-economic environment. cultural environment, natural environment, transportation, as well as cost and constructability. The analysis and evaluation was carried out based on input from specialists in the respective areas and have been reviewed with relevant technical agencies. It is recognized that all the alignment alternatives being considered would have varying degrees of impacts associated with each factor group; however the preferred alternative was selected based on the best balance amongst all the factor groups. Part of this process included studying potential for impacts to Stewarttown Public School and road safety in the area, a concern that is shared by the Project Team and will continue to be examined as the project progresses. Alternative 1 (i.e. widening along existing Trafalgar Road) has been identified as the technically preferred alternative. The next phase of the project will focus on refinements to the plan, selection of a preference from Alternatives 1A, 1B or 1C and the preliminary design of that alternative and associated mitigation measures to accommodate some of the community impacts that it represents. If you are interested in further details regarding the aforementioned analysis and evaluation please feel free to contact the Project Team for further information.

Thank you for your interest in the Trafalgar Road Class EA Study. Should you have further questions, please feel free to contact the undersigned at 905-823-8500 or ahmedn@mmm.ca.

Yours truly, MMM Group Limited

Neil Ahmed, P.Eng. Project Manager

MARLI



Received at PIC#2 June 17, 2015

Public Consultation Centre #2
Wednesday, June 17, 2015
Mold Masters SportsPlex, 221 Guelph Street, Halton Hills

COMMENT SHEET

00			-	-	
CO	neve	nл		wп	-

CONCLINED ADOUT THE IMPACT OF HOUSEND VALUES ON THOMPSON & STATE IT BECAME VERY CLEMA NATUR JALKING TO GOUR STATE IT BECAME VERY CLEMA INAT OPTIONS 2 & S NERU NEVER STUDIED & THERE WAS NO EQUEERN FOR THE SCHOOL ON SIDE ROADIS & MRAFALGAR. TO INLL ME TAPT WIOWN, NG THE ROAD WOULD NOT INCREPSE TRAFFIC WAS A MAJOR INSULT! MAJOR HOUSING DEVELOPMENTS ARE PROPOSED FOR THE AREA BUSIND TAE SCHOOL WHICH WILL PLSU IMPACT SANDS THE ONLY REDSON YOU ARE GOING WITH OPTION I IS BECAUSE IT IS THE EASY WAS OUT. MOVING THE ROAD BETWEEN TRAFFIL 11 STAE EASY WAS OUT. MOVING THE ROAD BETWEEN TRAFFIL 12 INDICATED THE MEMBER ! ANOTHER MM. Noil Ahmed, P. Eng., Project Manager MMM. Group JOHN STAFF MEMBER ! ANOTHER JOHN STAFF MEMBER ! ANOTHER THOSE PRINT NAME.	swould not have snown option 2 and 3
Values on Thompson & Stavartown Road AFTER PALKING TO YOUR STATE IT BECAME VERY CLEM INAT OPTIONS 2 & S NERE NEVER STUDIED & THERE WAS NO EQUEERN FOR THE SCHOOL ON SIDERORDIST TRAFFILED . TO IELL METHAT WIDENING THE ROAD WOULD NOT INCREPSE TARFFIC WAS AMAJON INSULT! MAJON HOUSING DEVELOPMENTS ARE PROPOSED FOR THE AREA BENIND THE SCHOOL WHICHWILL ALSO IMPACT SALUTO THE ONLY REASON YOU ARE GOING WITH OPTION IS BECAUSE IT IS THE EPSY WAS OUT. MOVING THE ROAD BETWEEN FRAFAL Place your completed comment sheet in the box provided or return by Friday, July 3, 2015 to: KM'S AWAY AS I WAS TOLD B. MM. Noil Ahmed, P. Eng., Project Managor MMM Group 2655 Noth Sheridan Way Mississauga, Ontario LSK 2P8 Phone: 905-823-8503 PROJECTS ON FORTON ON SIDEMED Email: AhmedN@mmm.ca	if off the table as we would preferred those.
AFTER PALKING TO GOUR STAT. FIT BECAME VERY CLERK INAT OPTIONS 2 & S NERU NEVER STUDIED & HERE WAS NO EGNCETH FOR THE SCHOOL ON SIDEROADIS & IRAFALGAR, TO IELL METAPT WIDENING THE ROAD WOULD NOT INCREPSE TRAFFIC WAS AMAJON INSULT MADON HOUSING DEVELOPMENTS ARE PROPOSED FOR THE AREA BENIND THE SCHOOL WHICHWILL ALSO IMPRET SAFUTS THEONLY REASON YOU ARE GOING WITH OPTION I IS BECAUSE IT IS THE EPSY WAS OUT. MOVING THE ROAD BETWEEN TRAFAL Place your completed comment sheet in the box provided or return by Friday, July 3, 2015 to: KM'S AWAY AS I WAS TOLD B MIN. Neil Ahmed, P. Eng., Project Manager MMM Group SESS North Sheridan Way Mississauga, Ontario LSK 2P8 Phone: 905-823-8500 FRAY 905-823-823-800 FRAY 905-823-823-800 FRAY 905-823-823-823 FRAY 905-823-823-823 FRAY 905-823-823-823 FRAY 905-823-823-823 FRAY 905-823-823-823 FRAY 905-823-82	concerned about the impact of housing
MART OPTIONS 2 + 3 WERE NEVER STUPIED & THERE WAS NO EQUEENN FOR THE SCHOOL ON SIDERORDIST MRAFALGAR. TO TELL METAPT WIOWN, NO THE RORD WOULD NOT INCREPSE TRAFFIC WAS AMAJON INSULT MAJON HOUSING DEVELOPMENTS ARE PROPOSED FOR THE AREA BENIND THE SCHOOL WHICH WILL ALSO IMPACT SAFETY ME ONLY REASON YOU ARE GOING WITH OPTION I IS BECAUSE IT ISTAE EPSY WAT OUT. MOVING THE ROAD BETWEEN TRAFAL IT ISTAE EPSY WAT OUT. MOVING THE ROAD BETWEEN TRAFAL WING ALMOH, P. Eng., Project Manager MMM Group JOUN STAFF MEMBER! ANOTHER MISSISSAUGA, ONTAIN LISK 2P8 THOSE TON THE ONSIDERED PLEASE PRINT NAME:	values on Thompson + Stawarttown Road
MAS NO EQNCERN FOR THE SCHOOL ON SIDEROADIST MRAFALGAR. TO THE METAPT WIDEN, WE THE ROAD WOULD NOT INCREPSE TRAFFIC WAS AMAJOR INSULT MAJOR HOUSING DEVELOPMENTS ARE PROPOSED FOR THE AREA BENIND THE SCHOOL WHICH NILL PLSO IMPRET SAFUTY ME ONLY REPSON YOU ARE GOING WITH OPTION I IS BECAUSE IT IS THE EPSY WAS OUT. MOVING THE ROAD BETWEEN PRAFAL Place your completed comment sheet in the box provided or return by Friday, July 3, 2015 to: KM'S AWAY AS I WAS TOLD B. MIN. Neil Ahmed, P. Eng., Project Manager MIMM Group 2855 North Sheridan Way Mississauga, Ontario LSK 2P8 Phone: 905-823-8500 Fax: 905-823-8500 Fax: 905-823-8500 Fax: 905-823-8500 PLEASE PRINT Name:	AFTER PALKING TO YOUR STAFFIT BECAME VERY CLEAN
HRAFPLEAR. TO INLL METAPT WIOWN, WE THE ROAD WOULD NOT INCREPSE TRAFFIC WAS AMAJON INSULT! MAJON HOUSING DEVELOPMENTS ARE PROPOSED FOR THE AREA BEHIND THE SCHOOL WHICHWILL ALSO IMPACT SAFUTY WHEONLY REDSON YOU ARE GOING WITH OPTION I IS BECAUSE IT IS THE UPSY WAS OUT. MOVING THE ROAD BETWEEN TRAFAL Place your completed comment sheet in the box provided or return by Friday, July 3, 2015 to: KM'S AWAY AS I WAS TOLD B WINN Noil Ahmed, P. Eng., Project Manager MMM Group 2655 North Sheridan Way Mississauga, Ontario LSK 2P8 Phone: 905-823-8503 FAX: 905-823-8503 FAX: 905-823-8503 FAX: 905-823-8503 FAX: PLEASE PRINT NAME:	THAT OPTIONS 2 + 3 NORE NOVER STUDIED + THERE
MOULD NOT INCREPSE TRAFFIC WAS AMAJOR INSULT. MAJOR HOUSING DEVELOPMENTS ARE PROPOSED FOR THE AREA BEHIND THE SCHOOL WHICHWILL ALSO IMPACT SALUTO MEONLY REASON YOU ARE GOING WITH OPTION I IS BECAUSE IT IS THE EPSY WAS OUT. MOVING THE ROAD BETWEEN TRAFFEL Place your completed comment sheet in the box provided or return by Friday, July 3, 2015 to: KM'S AWAY AS I WAS TOLD B MIN. Neil Ahmed, P. Eng., Project Manager MMM Group JOUN STAFF MEMBER! ANOTHER TOLD EPTYON TANT OPTION 2 & SWENE Phone: 905-823-8500 PRICE PRINT Name: NAME:	WAS NO EGNCERN FOR THE SCHOOL ON SIDE ROADIST
AREA BENIND THE SCHOOL WHICHWILL PLSO IMPACT SALUTO THE ONLY REPSON YOU ARE GOING WITH OPTION I IS BECAUSE IT IS THE EPSY WAT OUT. MOVING THE ROAD BETWEEN PRAFAL Place your completed comment sheet in the box provided or return by Friday, July 3, 2015 to: KM'S AWAY AS I WAS TOLD B. WINNEI Ahmed, P. Eng., Project Manager MMM Group 2655 North Sheridan Way Mississauga, Ontario L5K 2P8 Those 905-823-8500 Fax: 905-823-823-8500 Fax: 905-823-823-8200 Fax: 905-8	,
AREA BENIND THE SCHOOL WHICH WILL ALSO IMPACT SAKUTO THE ONLY REASON YOU ARE GOING WITH OPTION I IS BECAUSE IT IS THE UPSY WAT OUT. MOVING THE ROAD BETWEEN TRAFAL Place your completed comment sheet in the box provided or return by Friday, July 3, 2015 to: KM'S AWAY AS I WAS TOLD B Mr. Neil Ahmed, P. Eng., Project Manager MMM Group 2655 North Sheridan Way Mississauga, Ontario LSK 2P8 Phone: 905-823-8500 Fax 905-823-8500 Fax 905-823-8500 Fax 905-823-8500 PLEASE PRINT Name:	
Mr. Neil Ahmed, P. Eng., Project Manager MMM Group 2855 North Sheridan Way Mississauga, Ontario L5K 2P8 Phone: 905-823-8503 Email: AhmedN@mmm.ca MIS AWAY AS I WAS TOLD B TOLD FOR TOP TON 2 1 5 WENCE TO NOT OPTION 2 1 5 WENCE PLEASE PRINT Name: Name:	
Place your completed comment sheet in the box provided or return by Friday, July 3, 2015 to: KM'S AWAY AS I WAS TOLD B KM'S AWAY AS I WAS TOLD B Mr. Neil Ahmed, P. Eng., Project Manager MMM Group 2655 North Sheridan Way Mississauga, Ontario L5K 2P8 Phone: 905-823-8500 Fax: 905-823-8503 Email: AhmedN@mmm.ca PLEASE PRINT Name:	
Mr. Neil Ahmed, P. Eng., Project Manager MMM Group 2655 North Sheridan Way Mississauga, Ontario L5K 2P8 Phone: 905-823-8500 Fax: 905-823-8503 Email: AhmedN@mmm.ca KM'S AWRY AS I WAS TOLD B YOUR STAFF MEMBER! ANOTHER INDICATION JANT OPTION 2 1 3 WENCE PLEASE PRINT Name:	
Mr. Neil Ahmed, P. Eng., Project Manager MMM Group 2655 North Sheridan Way Mississauga, Ontario L5K 2P8 Phone: 905-823-8500 Fax: 905-823-8503 Email: AhmedN@mmm.ca KM'S AWRY AS I WAS TOLD B YOUR STAFF MEMBER! ANOTHER INDICATION JANT OPTION 2 1 3 WENCE PLEASE PRINT Name:	Place your completed comment sheet in the box provided or return by Friday, July 3, 2015 to:
Mississauga, Ontario L5K 2P8 Phone: 905-823-8500 Fax: 905-823-8503 Email: AhmedN@mmm.ca PLEASE PRINT Name:	Mr. Neil Ahmed, P. Eng., Project Manager MMM Group Your STAFF MEMBER! ANOTHER 2655 North Sheridan Way
PLEASE PRINE Name:	Mississauga, Ontario L5K 2P8 Phone: 905-823-8500 TNDIEDTON ANT OPTION 2 + 5 WENE
Name:	Email: AhmedN@mmm.ca
_	PLEASE PRINT
	Name:
Address:	Address:



2655 North Sheridan Way, Suite 300 Mississauga, ON Canada L5K 2P8 t: 905.823.8500 | f: 905.823.8503

www.mmmgrouplimited.com

August 20, 2015



Re: Trafalgar Hoad (Regional Road 3) Transportation Corridor Improvements
Steeles Avenue (Regional Road 8) to Highway 7
Class Environmental Assessment Study
Halton Region

Dear

On behalf of Halton Region, we would like to thank you for attending the Public Information Centre (PIC) for the above-noted study on June 17, 2015 and for providing your comments to the Project Team.

Your concerns related to cemetery access have been noted. Ensuring that safe and effective access is provided for residents, businesses, and other properties along the corridor such as St. John's Anglican Church and its cemetery are of high importance to the Project Team. Accesses along the Trafalgar Road corridor will be reviewed in greater detail as the study progresses. The next phase of the project will focus on refinements to the plan, selection of a preference from Alternatives 1a, 1b or 1c and the preliminary design of that alternative and associated mitigation measures to accommodate some of the community impacts that it represents. The Project Team will determine access requirements and/or potential property impacts as the project progresses in the coming months. If you are interested in further details regarding the plans shown at the PIC, please feel free to contact the Project Team for further information.

Thank you for your interest in the Trafalgar Road Class EA Study. Should you have further questions, please feel free to contact the undersigned at 905-823-8500 or ahmedn@mmm.ca.

Yours truly, MMM Group Limited

Neil Ahmed, P.Eng. Project Manager



Received at PIC#2
June 17, 2015

Public Consultation Centre #2
Wednesday, June 17, 2015
Mold Masters SportsPlex, 221 Guelph Street, Halton Hills

COMMENT SHEET

COMMENTS

My name 15 and am a
Warden for St. John's Anglian Church at the Corner of 15th Sideroad & Trafolger Road.
15th ederad & Trafology Road.
Also associated with the Church is the Cemetery located on the east side of trafalgar Rd.
the east side of teafalous Pl
The tust stat of trataigar Ad.
My concern is associated with the cemetery. We neco
to continue to have vehicular access and pedestrian access
to the cemetery. The plan that I looked at showed
potential impact to the current access and potentially to
the property. Note that we already have access problems
to the property due to decisions that were made when
Trafalgar Rd was extended north many years ago.
Please keep this access in mind and make provisions for
can be reached by Phone . If there are any questions email at
can be reached by Phone,
email at
Place your completed comment sheet in the box provided or return by Friday, July 3, 2015 to:
Mr. Neil Ahmed, P. Eng., Project Manager
MMM Group
2655 North Sheridan Way
Mississauga, Ontario L5K 2P8 Phone: 905-823-8500
Fax: 905-823-8500
Email: AhmedN@mmm.ca
Enal. Almedia financa
PLEASE PR
Name:
Address:
Thank you for your participation. The ourgose of the information being gathered on this form is to ensure that further information, when it becomes

available, can be forwarded to those parties who have expressed an interest in this study and to gather information from the public for use in the study. Information will be collected in accordance with the Municipal Freedom of Information and Protection of Privacy Act. With the exception of personal

information, all comments will become part of the public record.

Stewarttown Gas Bar 11410 Trafalgar Rd.

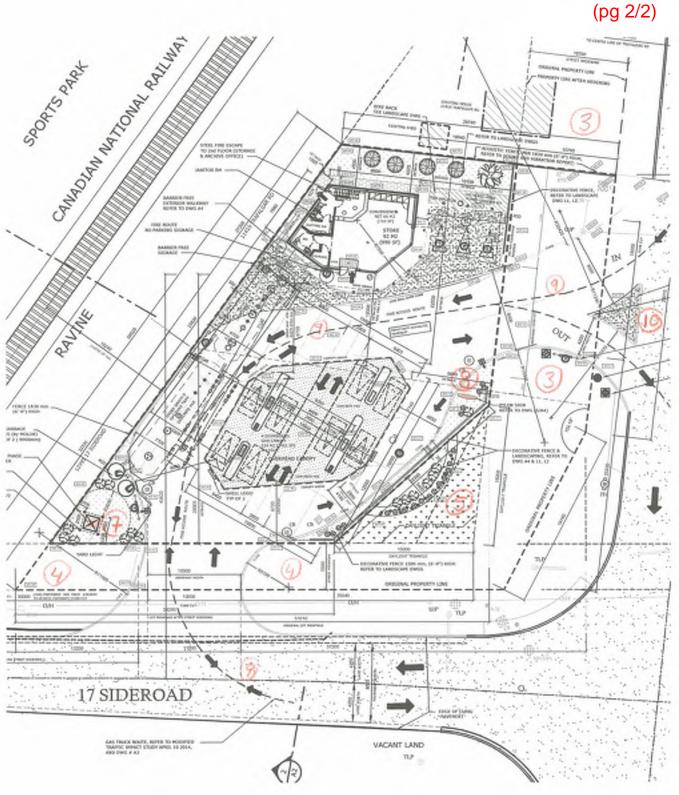
Received at P1C#2 Received at PIC#2 June 17, 2015 (pg 1/2)

Conditions & Status

- 1) Building Permit Application: 90% Progress
- 2) Site Plan Approval: 90 % progress, depend on Sewer Extension
- 3) Trafalgar Rd Widening: already taken 10.7 m.
- 4) 17 Sideroad widening: already taken 5.0 m.
- 5) Daylight Triangle: already taken 15.0 x 15.0 m
- 6) Sewer Extension: almost Private Gravity Sewer on Trafalgar Rd to Thompson Drv.
- 7) Hydro Transformer, in Process (facing 17 Sideroad)
- 8) Pylon Sign: facing Trafalgar Rd. (2000 mmm x 700 mm high)
- 9) Gas Truck Route condition: (IN) Trafalgar Rd, (OUT) 17 Sideroad then East to Trafalgar.
- 10) IN-OUT Traffic Island

RAFID KUSTOU-OAA
RALLY ARCHITECTS 416 494 9764

Received at PIC#2 June 17, 2015 (pg 2/2)



Stefan Sirianni

Subject:

11410 Trafalgar Rd

Received via email June 18, 2015

From: RALLY Architects [mailto:rallyarch@gmail.com]

Sent: June-18-15 6:09 AM

To: Katherine Jim

Cc: 'Sam Ganni'; Neil Ahmed Subject: 11410 Trafalgar Rd

Proposed Gas Bar: 11410 Trafalgar Rd, Georgetown

Good morning Catherine

Nice to see you yesterday and thank you for the valuable information

You can flow with me on this email address. And I really need to know why we were not invited in the 1st presentation on Nov 2014?? We could do something more practical and better Site Plan Layout for your benefits.

Thank you Rafid Kustou RALLY Architects

Stefan Sirianni

From: RALLY Architects [mailto:rallyarch@gmail.com]

Sent: July-02-15 8:40 AM

To: Katherine Jim

Cc: Neil Ahmed; 'Sam Ganni' **Subject:** FW: 11410 Trafalgar Rd

11410 Trafalgar Rd + 12995 17 Sideraod Stewarttown Gas Bar

Good morning Kathrine I wish you had a good holiday and Happy Canada Day

I like to coordinate the site plan drawing of our proposed project (Gas Station & Convenience Store) on the Lot at address above. I checked the info on the website, but didn't manage to download clear PDF. See attachment

I need your help: I PDF or basic CAD file for the option of Trafalgar Road alternation, at the intersection of Trafalgar and Maple Ave. I will use that to locate my dwgs on the proposed study.

The Study had killed our Project. I need to submit a report to Halton Region to explain the damage that all related options (to this intersection) will cause to our project. This beautiful dream for my client is over.

Please also respond to my email below, (before 2 weeks), or direct it to the right person

Thank you

Rafid Kustou – OAA Architect and Project Manager From: RALLY Architects [mailto:rallyarch@gmail.com]

Sent: July-13-15 11:35 AM

To: jim.harnum@halton.ca; david.simpson@halton.ca; lisa.deangelis@halton.ca; trish.holden@halton.ca

Cc: 'Sam Ganni'; Neil Ahmed; Katherine Jim; 'Clark Somerville'

Subject: Stewarttown Gas Bar at 11410 Trafalgar Rd

Stewarttown Gas Bar: Gas Station, Convenience Store and Site Accessories 11410 Trafalgar Rd and 17 Sideroad, Stewarttown, Halton Hills

Site Plan Application # D11 SPA 14.007 Building Permit Application # 14-110127 Site Services Permit Application # 14-110140

Mr. Jim Harnum, CET, MBA Commissioner / Public Works / The Regional Municipality of Halton 905-825-6000 ext. 7699, E-mail: <u>Jim.harnum@halton.ca</u>

Dear Mr. Harnum,

After our important meeting with yourself, Mr. David Simpson, Ms. Trish Holden and Ms. Lisa De Angelis on June 16 2015, and attending on the next day the public presentation for the new planning and widening for Trafalgar Rd. We had reviewed all options presented by MMM Group for Trafalgar Rd improvement, and our conclusions are:

Location & Traffic:

- The 1st priority to any Gas Bar project is an Open Traffic, when reviewing the options, we found that we will lose business opportunity (for Gas Station) because direct Traffic volume will be reduced, the new Trafalgar Layout with Cul-de-sac. will not attract drivers. And:,
- 2. One of the main business in this project is to sell Diesel: the new plan to use dead-end road (Cul De Sag) will reduce and eliminate small and large Trucks to turn-on from Trafalgar Rd to fill Diesel, there is no easy access & circulation to encourage business.

Planning, Design & Layout, Public Services:

- 3. It seems in options (1 A) and (I C) presented by MMM consultant that 17 Sideroad becomes the main active street in our project and not the new Dead-End Driveway (Cul De Sac), and almost 17 Sideroad will be our Lot frontage. So that needs a new design and Layout to follow this new condition.
 - Because we are at final stage of Site Plan Approval & Building Permit, any small change in Driveways of Layout will change full set of previous engineering drawings and studies: so the Site Plan Application and Building Permit will need a revision, then will need time and fees to changes all consultant drawings: Architectural Site Plan Layout, Site Services, Traffic Study, Sound Report, Landscaping and all Consultant Engineering drawings.
- 4. Although if we get the Building Permit now and we construct/build the current Layout & the Project (per Option 1A or 1C) in 8 months, we can not use it or connect services. Because the Region will take a lot of time to finalize all the details, services and Infra-Structure for the new preferred option of Trafalgar Rd. improvement. And:

Time:

5. The most disappointed issue because of the delay in the process: we lost the deal of both famous Gas Suppliers: ESSO in 2012 and recently SHELL Canada.

6. If we had invited early to this Study, we might had saved time to discuss with the Region and MMM consultant a better option that fits our need, or had an opportunity to cancel our project earlier.

Conclusion:

As an Architect, Designer and Project Manager of this project, each line on site plan drawings was for a reason and has a meaning. I did before around 50 revisions for the current Site Plan Layout. I am the last one, who want to stop this project, but for the benefits of my Client: *it is time to lock the Hose of money & payments and to stop wasting more Time*, it is the end of 5 years project: Stewarttown Town Gas Bar.

• There is one good point: this Property had an important role in this study, and it still has the Zone of HC (Hamlet commercial) & specifically for Gas Station, so either the Town of Halton Hills or the Region has the opportunity to continue the same use or to rezone for another use to fit the study.

From overall Study by MMM:

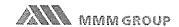
The preferred options are (Alternative 2,3) which re-direct Trafalgar Rd and locate the Pass-By few kilometres to the west of our project (west of the Sport Park). Which will keep our current Design and Traffic Circulation. We were told about this options in 2010. That will keep Trafalgar Rd as a Local town road and keep the existing character of Georgetown, or:

From the preferred 3 options by MMM:

We simply support option 1B (attached); and want to follow Region's procedure and a good evaluation for our Land, efforts, and time we spent. The Region will own this corner for better improvement and options for Trafalgar Rd.

Thank you for your efforts and we appreciate a quick response & decision. If you need more details or a meeting is required, please contact at my information below

-On behalf of 2228730 ON Inc: Rafid Kustou, B Sc. Eng. Arch, OAA. RALLY Architects / Principal 416 494 9764, rallyarch@gmail.com



2655 North Sheridan Way, Suite 300 Mississauga, ON Canada L5K 2P8 t: 905.823.8500 | f: 905.823.8503

www.mmmgrouplimited.com

August 20, 2015



Re: Trafalgar Road (Regional Road 3) Transportation Corridor Improvements Steeles Avenue (Regional Road 8) to Highway 7 Class Environmental Assessment Study Halton Region

On behalf of Halton Region, we would like to thank you for attending the Public Information Centre (PIC) for the above-noted study on June 17, 2015 and for providing your comments to the Project Team.

Your preference for Alternatives 2 and 3 has been noted. While Alternatives 2 and 3 as bypass corridors would have fewer residential impacts (particularly along the existing Trafalgar Road corridor), the analysis and evaluation completed took into consideration a variety of factors related to socio-economic environment, cultural environment, natural environment, transportation, as well as cost and constructability. The analysis and evaluation was carried out based on input from specialists in the respective areas and have been reviewed with relevant technical agencies. It is recognized that all the alignment alternatives being considered would have varying degrees of impacts associated with each factor group; however the preferred alternative was selected based on the best balance amongst all the factor groups. Alternative 1 (i.e. widening along existing Trafalgar Road) has been identified as the technically preferred alternative. While this alternative would mean a widened road through Stewarttown, it would also provide the community with a much needed grade separation at the CN Rail crossing. Alternative 1 also has considerably smaller impacts to natural environment and agricultural lands. A bypass alternative would disturb the Stewarttown Woods area, and the Black Creek valley to the west. Land adjacent to Alternative 1 is already mostly disturbed in comparison. Further to this, one of the main reasons the alignment is primarily to the east onto the Club at North Halton's property versus the west, is to avoid directly impacting residential properties wherever possible. The Project Team is working closely with the golf course to help mitigate any impacts this might have on their operations.

Safety is the top concern of Halton Region. The next phase of the project will focus on the preliminary design of Alternative 1 and associated mitigation measures. During this stage, issues related to speed along the corridor will be addressed. The Project Team will be working closely with property owners and the community at large to help improve what many others have

expressed is a major concern in the area. Halton Region will review the posted speed based on adjacent land uses once the corridor has been widened to 4 lanes.

Halton Region has initiatives in place to ensure that well water quality is checked and maintained before, during, and after construction. The Region follows strict guidelines and protocols to ensure high water quality. Methods of reducing salt runoff from roadways may be examined as part of the next phase as well. Your comments have been noted to Regional staff.

The Region's Operations Department will be involved during detail design to confirm operational details such as snow removal and other maintenance and operational needs along the widened Trafalgar Road.

Mitigation measures will be developed to address impacts to natural environment features associated with Alternative 1. The Project Team has been and will continue to consult with staff from Conservation Halton, Credit Valley Conservation and Ministry of Natural Resources and Forestry.

Your concern regarding property compensation has been noted. In general, properties required as part of the roadway improvements will be compensated based on fair market value. Representatives from the Region's Realty Department will discuss in further detail with the respective property owner during detailed design.

If you are interested in further details regarding the aforementioned analysis and evaluation please feel free to contact the Project Team for further information.

Thank you for your interest in the Trafalgar Road Class EA Study. Should you have further questions, please feel free to contact the undersigned at 905-823-8500 or ahmedn@mmm.ca.

Yours truly, MMM Group Limited

Neil Ahmed, P.Eng. Project Manager

MALL



June 17, 2015

Public Consultation Centre #2 Wednesday, June 17, 2015 Mold Masters SportsPlex, 221 Guelph Street, Halton Hills

COMMENT SHEET

COMMENTS
WE LIVE AT TRAFALGAR RD AND ONE CONCERN I HAVE IS
THAT MAKING TRAFAIGAR A 4 LANE ROAD WILL MAKE IT NEXT
TO IMPOSSIBLE FOR US TO GET OUT OF OUR DRIVEWAYS SAFELY. A
TURN LANG WOULD GERTAINLY MAKE IT EASIER AND SALER FOR GETTING
IN + OUT OF OUR DRIVEWAY. THE TRAFFIE ALREADY COMES DOWN
THE ROAD AT SO/mph + it is marked 60/mph - NIXT TO NO ONE
DOES THE 60/mph posted speed speed so IF IT BECOMES 4 LANES THE
SPEED DOWN THE HILL WILL INCREACE (PUTTING A STOP LIGHT AT
THE TOP NORTH OF STEWARTTOWN WILL NOT HELP SLOW POWN THE
SPORTOS AT ALL)
Place your completed comment sheet in the box provided or return by Friday, July 3, 2015 to:
Mr. Neil Ahmed, P. Eng., Project Manager
MMM Group
2655 North Sheridan Way
Mississauga, Ontario L5K 2P8 Phone: 905-823-8500
Fax: 905-823-8503
Email: AhmedN@mmm.ca
PLEASE PRINT
Name:
Address:



June 18/15

Trafalgar Road (Regional Road 3) Transportation Corridor Improvements Steeles Avenue (Regional Road 8) to Highway 7 Class Environmental Assessment Study Received V

Received via email June 18, 2015

Public Consultation Centre #2
Wednesday, June 17, 2015
Mold Masters SportsPlex, 221 Guelph Street, Halton Hills

COMMENT SHEET

CO	R.A	R/A		NIT	re
-	IVI	IVI	ᆮ	IN I	ıə

COMMENTS	
I was at the meeting last night (dune 17th) and sent oft	a quick commend
because it was already \$130 but I would like to Sollow up u	
dust to finish all my concern from last night about the sp.	
I have been hid turning into my drive way + put across my front 1	
killed on my neighbours next cloor front laws cand that was w	hen the speed was posted at
60/mph through the valley Increasing the speed with more lanes	will not make our quality
of life sufer or wetter as has been expressed to us	
My next concern is for our water supply. When they work	er on the sewers for
Stewarthown the water is our well was affected. With the	e witering as Trafalgor Rd
it will bring the road closer to our well and raises a huge	concern about the quality
of our water for living. (When the new sewers went in we we	
to get them waters we were willing to pay 20,000 while other	The state of the s
sewers for free. Even if we load all of the pipe ourselves i	
The men off from the road when it rains has always put.	
stopping short of where our well site. With the road built a	The state of the s
off will easily reach + onter my well compremising the quality	A COMPANY OF THE PROPERTY OF T
Next concern would be with the guardity of snow that would	The state of the s
the expension we will get double the amount of snow at the	
(2 lanes worth rather them 1) that will have to be moved in a	rder for us to live our
lives throughout The winks morths. We are seniors and show	
task - doubling the load will be much worse. Will the town	
plows leave at the end of our driving in a time by fushion?	
Next concern for today is what compensation will we get to	or our property as this most
will devalulate our home/property. Will our texes get redu	
property value be recognized + will we receive manetury value	
We feel it make more sense to go through rural property (for	
adjected the new road could be built with no interruptions	to the travel community
Place your completed comment sheet in the box provided or return by Friday, July 3, 20	115 to: + when they are ready
	be linked up to the current
Mr. Neil Ahmed, P. Eng., Project Manager	road if would be a minimal
MMM Group	hassle

Mr. Neil Ahmed, P. Eng., Project Manager MMM Group 2655 North Sheridan Way Mississauga, Ontario L5K 2P8 Phone: 905-823-8500

Fax: 905-823-8503 Email: AhmedN@mmm.ca

PLEASE PRINT

Name: Address:

Stefan Sirianni

From:

Sent: July-02-15 6:44 PM
To: Reid, Jeffrey

ubiaste

Subject: concerns and thoughts

Hi Jeffrey

I was at the meeting on June 17th and hastily filled out a comment sheet and then sent another one on June 18th. I did send them to Neil Ahmed but when I read the article decided to recap them and send you off a copy - just in case.

My first concern was for safety if the road is widened through the valley in Stewarttown. The speed is posted now at 60/mph and if you have ever travelled on Trafalgar Rd through Stewarttown you know that that speed is rarely observed. I have been hit trying to turn in my driveway, I know that my next door neighbour's son has been hit trying to get into their driveway and a girl died on the neighbour's front lawn - all speed related. If you make Trafalgar Road 4 lanes through the town of Stewarttown the risks will only increase. Drivers will certainly see it as a change to zoom past other drivers at speed that would scare me. They rarely do under 80/mph hour now and if I do 60/mph as posted they are right on my tail and honking at the inconvenience of my doing the speed. It will be twice as hard to turn north out our driveway and even when the way is clear (with no cars coming down the hill) to turn south by the time I reach the bridge someone is on my tail. It will not be safer as one of the people at the meeting tried telling me as I live there and see the traffic flow - not some study but real life.

My next concern is the integrity of our water supply. When they worked on Stewarttown Road to put in the sewers the level of our well dropped significantly and they worked closer to the river than my house. How will our well be affected by construction if it were to happen? Also the runoff from the road now pours down our driveway and stops just short of the well. If there was construction and the road came closer to my well the quality of the water will be affected. Just the salt and dirt going into my well will make it not drinkable. When the town put in the sewers along Stewarttown Road we were not included in that project and told (even if we laid all the pipe and just punched into the system) we would have to pay \$20,000 to join up in order to have sewers and water. The others in Stewarttown did not have to pay and it is too huge a cost for seniors (at least ourselves and neighbours) too handle. What will do for water if the expansion comes through Stewarttown on Trafalgar?

The next concern as seniors is the double amount of snow that would be ploughed at the end of our driveway. My husband has had 3 heart attacks and moving a double dose of snow each snow fall from the end of our driveway could quite honesty be very hazardous for us. Will the town shovel us out and in a timely matter with each snow fall? Should anything happen how will emergency vehicles get in to our house if we can't move all the snow put there by the plows? The next concern is for the natural habitat which borders us on the north. The frogs, turtles, geese, rabbits and I couldn't even name the other animals that are in there. What happens to them and their environment? More and more land is being lost to progress and nature is suffering. We have a symphony of nature living right next door with animals all the time - what becomes of their natural habitat?

Another concern is what compensation will we get for our property as an 4 land highway will devaluate our home/property. Will our taxes get reduced? Will the loss of property value be recognized and will we receive monetary value for the lose?

I would also like to know if they "have to" or want to follow Trafalgar as closely as possible (as I was told) and come through Stewarttown then why are they veering into the golf course when they already have expropriated property on the west side of the street the same as us? Why do they get the priviledge of a private, quiet road in front of their houses with the benefit of keeping the land? We feel it makes more sense to go through rural property (farm land) where no houses are affected and the new road build with no interruptions to the travel community - and when the road was complete it could be linked up to Trafalgar wherever with minimal hassle. No one wants a highway in their front yard and as progressive moves on we will see that land go to development and with road already there the people who would live there would do so with the road already built and it wouldn't be the uproar that it is now. Expropriating the houses (that are not garbage as some people very loudly Kept saying) in the valley disrupts the lives of the people who call it home, not to mention the school and the risks it will bring to the kids as they cross the road for their track and field

training, and to walkers out and about seems much more disrupting and senseless than to cross land where there are no people and natural habitat for wild life.

Thanks for reading and I hope considering the impact of going through Stewarttown and instead of going through the village, building a bypass around the village

Sincerely





MMM Group Limited

2655 North Sheridan Way, Suite 300 Mississauga, ON Canada L5K 2P8 t: 905.823.8500 | f: 905.823.8503

www.mmmgrouplimited.com

August 21, 2015

Re: Trafalgar Road (Regional Road 3) Transportation Corridor Improvements Steeles Avenue (Regional Road 8) to Highway 7 Class Environmental Assessment Study Halton Region

Dear

On behalf of Halton Region, we would like to thank you for providing your comments to the Project Team for the above-noted study.

Intersection designs and treatments along the Trafalgar Road corridor will be explored in further detail as the study progresses. While roundabouts have been successfully implemented in several southern Ontario municipalities (including examples within Halton Region) the high volume of heavy trucks along the Trafalgar Road corridor may not be ideal for the implementation of roundabouts within the Study Area. A four-lane roundabout introduces more complexity from an active transportation perspective, for example, continuity of bike lanes or crossings of multi-use paths. The Project Team will complete a detailed traffic analysis and roundabout 'screening' to determine if any intersections within the Trafalgar Road Corridor should be considered/included within the preferred preliminary design.

Detailed plans for the project can be found on Halton Region's website, if you are interested in further details regarding the aforementioned analysis and evaluation please feel free to contact the Project Team for further information.

Thank you for your interest in the Trafalgar Road Class EA Study. Should you have further questions, please feel free to contact the undersigned at 905-823-8500 or ahmedn@mmm.ca.

Yours truly,

MALL

MMM Group Limited

Neil Ahmed, P.Eng. Project Manager

On 2015-07-02, at 6:59 AM,

Good morning Mr. Reid,

I have been trying to find the diagram(s) of the three alternatives for the Trafalgar Rd at Maple alternatives, as discussed in the Independent by Lisa Tallyn, but they appear are unavailable in the website. Could you please let me know how to see them, because the diagrams in the paper are not clear enough.

Many thanks,

From: Neil Ahmed

Sent: July-04-15 5:00 PM

To: Katherine Jim; Stefan Sirianni **Subject:** Fwd: Trafalgar Rd changes

Neil

Begin forwarded message:

From:

Date: July 4, 2015 at 12:24:03 PM EDT

To: <jeffrey.reid@halton.ca>, <ahmedn@mmm.ca>

Subject: Re: Trafalgar Rd changes

Hello again,

I was unable to see a more detailed view than the ones in the Independent, however I have a couple of comments please.

I wonder if roundabouts are being considered for the designs for the intersections first at Maple and Trafalgar, although it appears that Trafalgar goes under Maple in alternatives 1A and 1C, and secondly for the one at Hwy 7 and Trafalgar.

This last one is often a bottleneck, and with the traffic lights, can often stop many vehicles from the north and from Trafalgar, for only one or two wishing to continue on Hwy7 from Georgetown. Having driven in many countries that have roundabouts like Finland and other Scandinavian countries (I have a son and his family living in Norway so visit often) as well as greater Europe and Australia/New Zealand, and the UK, I can only marvel at how traffic flow is enabled and not unduly stopped by roundabouts. In Finland where I know one of their national traffic psychologists, he told me such roundabouts are used as a psychological tool at the entrance to towns, in that drivers now realize they are in a reduced speed zone. One finds the same approach in Australia, for example on the coast road between Melbourne and Sydney.

The intersect between Trafalgar and Hwy 7 would be an interesting design challenge to permit easy and safe access to Lindsay Court, but having seen how they do this in other places, I think a roundabout would offer a great opportunity to have a relatively simple solution free of traffic lights.

With kind regards,

On 2015-07-02, at 6:59 AM,

Good morning Mr. Reid,

I have been trying to find the diagram(s) of the three alternatives for the Trafalgar Rd at Maple alternatives, as discussed in the Independent by Lisa Tallyn, but they appear are unavailable in the website. Could you please let me know how to see them, because the diagrams in the paper are not clear enough.

Many thanks,



MMM Group Limited

2655 North Sheridan Way, Suite 300 Mississauga, ON Canada L5K 2P8 t: 905.823.8500 | f: 905.823.8503

www.mmmgrouplimited.com

August 20, 2015

Re: Trafalgar Road (Regional Road 3) Transportation Corridor Improvements Steeles Avenue (Regional Road 8) to Highway 7 Class Environmental Assessment Study Halton Region

Dear

On behalf of Halton Region, we would like to thank you providing your comments to the Project Team for the above-noted study.

The implementation of active transportation facilities along the Trafalgar Road corridor is based on recommendations from the ongoing Halton Region's Active Transportation Master Plan (ATMP). The ATMP project web-page can be found at www.halton.ca/ActiveTransportation. The goal of implementing infrastructure such as bike lanes and multiuse paths is to promote cycling and walking in Halton Region. Without these facilities, there is little opportunity for residents to explore these modes of transportation as viable alternatives to cars for non-commuting trips like soccer practice, visiting neighbours, or running errands. The Project Team understands that impacts to residential properties may result in some locations, and the Project Team is exploring opportunities where the footprint may be minimized where feasible. The next phase of the project will focus on the preliminary design of Alternatives 1A, 1B, and 1C and associated mitigation measures. If you are interested in further details regarding the aforementioned analysis and evaluation please feel free to contact the Project Team for further information.

Thank you for your interest in the Trafalgar Road Class EA Study. Should you have further questions, please feel free to contact the undersigned at 905-823-8500 or ahmedn@mmm.ca.

Yours truly, MMM Group Limited

Neil Ahmed, P.Eng. Project Manager

MALL

From:

Neil Ahmed

Sent:

July-04-15 5:03 PM

To:

Katherine Jim; Stefan Sirianni

Subject:

Fwd: Trafalgar Road

Neil

Begin forwarded message:

From:

Date: July 3, 2015 at 6:50:36 PM EDT

To: "jeffrey.reid@halton.ca" < jeffrey.reid@halton.ca>, < ahmedn@mmm.ca>

Subject: Trafalgar Road

Dear Sirs

I am writing this brief letter after reading in the Georgetown Independent that you are looking for comments regarding the Trafalgar Rd changes.

I have a house and have lived here for 20 years between Maple avenue and Princess Ann, Before Princess Ann even connected to Trafalgar.

In all these years I have gotten to know what goes on and what will go on in the future in my neighborhood

For example; no children have ever walked to school along this route, almost nobody walks along here except a very small insignificant quantity of pedestrians.

Through the week no bicycles ride by, on the weekend maybe a couple. Nobody walks or rides their bike past here going to work at the Town works yard or anywhere else

Nobody walks to or rides a bike to the Jones funeral except me i walk its across the street

These things will not change. Because of where this road goes, north and south it is used mostly for commuters travelling from Acton or Erin etc heading for the

401. Also people who live in Georgetown for the most part take maple avenue to the 401 and hwy 7 to go to Erin or Acton These things won't change

Regarding the Trafalgar Rd Sports Park, If some one was to walk or ride there, which **they do not**, they would likely come from Maple avenue or up Trafalgar from Georgetown South. I am watching every night right now when the park is full and on weekend when there is a tournament. No bicycles, no pedestrians. I have been watching and looking and visiting this park more than most people, I walk my dog there. There is not ONE bicycle rack with that huge elaborate parking system because no one rides a bike there. There is no need for one. I have walked through and driven through many times specifically looking for these things, bikes, racks and pedestrians....None

There are never any funeral visitations during rush hour, never any sports scheduled for that time either. These things won't change.

The one thing that will of course change is the amount of rush hour traffic and daily truck traffic

This traffic does not require elaborate bicycle paths, side walks and division by a median. All these extras such as medians just bring the traffic closer to residential doors increase noise. Bike paths and sidewalks are going are only going to reduce the size of front yards and remove privacy and comfort of the existing residence with no real need.

PROPOSAL:

I would propose that If a single sidewalk and/or bike path is truly required it should be put on the west side of Trafalgar where it does not impose on the existing residence

I also note that the plans show for a considerable narrowing in front of my neighbors home directly across from Jones' funeral home anyway. This only shows by example that this road cross-section can be narrowed when required. Please take into consideration the impact on the residence already living here in conjunction with the specific needs of the town

Thank you

very much for considering my views and observations feel free to contact me at any





MMM Group Limited 2655 North Sheridan Way, Suite 300 Mississauga, ON Canada LSK 2P8 t: 905.823.8500 | f: 905.823.8503

www.mmmgrouplimited.com

August 20, 2015



Re: Trafalgar Road (Regional Road 3) Transportation Corridor Improvements Steeles Avenue (Regional Road 8) to Highway 7 Class Environmental Assessment Study Halton Region

Dear

On behalf of Halton Region, we would like to thank you for providing your comments to the Project Team for the above-noted study.

Your preference for Alternatives 2 and 3 has been noted. While Alternatives 2 and 3 as bypass corridors would have fewer residential impacts (particularly along the existing Trafalgar Road corridor), the analysis and evaluation completed took into consideration a variety of factors related to socio-economic environment, cultural environment, natural environment, transportation, as well as cost and constructability. The analysis and evaluation was carried out based on input from specialists in the respective areas and have been reviewed with relevant technical agencies. It is recognized that all the alignment alternatives being considered would have varying degrees of impacts associated with each factor group; however the preferred alternative was selected based on the best balance amongst all the factor groups. Alternative 1 (i.e. widening along existing Trafalgar Road) has been identified as the technically preferred alternative. While this alternative would mean a widened road through Stewarttown, it would also provide the community with much needed grade separations at the CN and Metrolinx Rail crossings, as well as active transportation facilities such as on-street bike lanes and a multiuse path. This Active Transportation infrastructure would provide an increase to pedestrian and driver safety within Stewarttown, and provide the community with viable transportation alternatives to driving. The design of Trafalgar Road is based on Halton Region design standards and is to meet the safety requirement of the road. Pedestrians and cyclists will have opportunities to cross at signalized intersections. The next phase of the project will focus on refinements to the plan, selection of a preference from Alternatives 1A, 1B or 1C and the preliminary design of that alternative and associated mitigation measures to accommodate some of the community impacts that it represents. If you are interested in further details regarding the aforementioned analysis and evaluation please feel free to contact the Project Team for further information.

Thank you for your interest in the Trafalgar Road Class EA Study. Should you have further questions, please feel free to contact the undersigned at 905-823-8500 or ahmedn@mmm.ca.

Yours truly, MMM Group Limited

Neil Ahmed, P.Eng. Project Manager

MARLI

From: Neil Ahmed
Sent: July-04-15 5:15 PM

To: Katherine Jim; Stefan Sirianni

Subject: Fwd: Trafalgar Rd Transportation Corridor

Neil

Begin forwarded message:

From:

Date: July 3, 2015 at 1:24:15 PM EDT

To: < ieffrey.reid@halton.ca >, < ahmedn@mmm.ca >

Cc:

Subject: Trafalgar Rd Transportation Corridor

Good afternoon Mr. Reid and Mr. Ahmed,

I am writing to you regarding the proposed changes to the Trafalgar Road corridor. As a resident of the area, at 24 Callaghan Crescent, I see that these changes will have a major impact on the community and the properties that border the road in question.

As a stakeholder in the proposal, I would definitely prefer the options 2 and 3, where the road is moved to the west and rejoins #7 north of the community. I feel that these options would have impact on a fewer number of property owners and these options don't seem to present the safety concerns that I see with options 1a-c.

Safety is my first concern. It seems unbelievable that the current road could be widened to 4 lanes in a safe manner. Trafalgar Road is very close to the properties of many people from Hway 7 down to 15th Sideroad. It would seem to me that adding another two lanes would definitely put many huge trucks barreling down the road, right in our yards. I would imagine that the Region of Halton has done traffic studies, but there is already a serious concern with the speed at which drivers head south on Trafalgar from Hway 7. The current speed limit is 60km/h and 30 km/h on the curve. Unfortunately, several drivers fail to yield to the traffic making a left hand turn from heading west on Hway 7 to south on Trafalgar. They simply speed up to pass the driver who has made the left hand turn onto Trafalgar. Drivers heading down from the Acton area often fail to yield and travel well beyond the posted 60 and 30 km/h posted maximums. It has happened more than a few times to myself and other residents. If you add another two lanes of traffic to this situation, it will not improve. With a four lane highway, drivers heading south on Trafalgar will travel faster with the wider road thereby increasing the already dangerous situation. How long is it before one of these huge trucks ends up in a backyard, front yard, on the school yard, etc?

Another safety issue is for the bike riders, dog walkers and runners that use the side of the road. I can't believe that widening this road would be a safe option for people who are improving their quality of life by making it more heavily traveled by trucks and fast drivers. I am positive that once the road is widened, there will be more and more huge trucks using the road and the speed of their travel on Trafalgar Road will increase. It's common for drivers to do this on a wider road.

Doesn't it make more sense to divert this traffic away from a more densely populated area where there is less opportunity for problems?

I don't see how the four lane highway will actually fit down the corridor without being right up against many properties in the area or actually on the properties of many. Doesn't it make more sense to take the road, as in options 2 and 3, through an area that will not have it built right up against our property lines? The construction and resulting 4 lane highway will impact fewer residents and business owners and be safer options for everyone if you take it west of where it sits now. With our property right against the road, the safety issues are of great concern to me. I also know that the noise and congestion will definitely make our community a less desirable place to live.

We have been property owners on for 14 years and are fully aware of the issues related to Trafalgar Road. I am not sure why taking the road on a safer and less congested path is not the preferred option. If it is a question of money, shouldn't the safety and the property values of the residents of Halton Hills be more important? We are taxpayers as well, and it seems that the safety of more constituents is being put into jeopardy as well as the value of our properties. Surely this is more important than the convenience of the drivers and huge trucks using the road (which will be provided for their use either way).

In closing, I am asking you to consider options 2 and 3 as the more desirable options for Trafalgar Road. They will be the safer and more valuable options for more constituents in Halton Hills.

Sincerely,





MMM Group Limited

2655 North Sheridan Way, Suite 300 Mississauga, ON Canada L5K 2P8 t: 905.823.8500 | f: 905.823.8503

www.mmmgrouplimited.com

August 20, 2015

Re: Trafalgar Road (Regional Road 3) Transportation Corridor Improvements Steeles Avenue (Regional Road 8) to Highway 7 Class Environmental Assessment Study Halton Region

Dear

On behalf of Halton Region, we would like to thank you for providing your comments to the Project Team for the above-noted study.

Your preference for Alternative 2 has been noted. While Alternative 2 as a bypass corridor would have fewer residential impacts, the analysis and evaluation completed took into consideration a variety of factors related to socio-economic environment, cultural environment, natural environment, transportation, as well as cost and constructability. The analysis and evaluation was carried out based on input from specialists in the respective areas and have been reviewed with relevant technical agencies. It is recognized that all the alignment alternatives being considered would have varying degrees of impacts associated with each factor group; however the preferred alternative was selected based on the best balance amongst all the factor groups. Alternative 1 (i.e. widening along existing Trafalgar Road) has been identified as the technically preferred alternative. While this alternative would mean a widened road through Stewarttown, it would also provide the community with much needed grade separations at the CN and Metrolinx Rail crossings, as well as active transportation facilities such as on-street bike lanes and a multiuse path. This Active Transportation infrastructure would provide an increase to pedestrian and driver safety within Stewarttown, and provide the community with viable transportation alternatives to driving. The design of Trafalgar Road is based on Halton Region design standards and is to meet the safety requirement of the road. Pedestrians and cyclists will have opportunities to cross at signalized intersections.

The next phase of the project will focus on refinements to the plan, selection of a preference from Alternatives 1A, 1B or 1C and the preliminary design of that alternative and associated mitigation measures to accommodate some of the community impacts that it represents. If you are interested in further details regarding the aforementioned analysis and evaluation please feel free to contact the Project Team for further information.

Thank you for your interest in the Trafalgar Road Class EA Study. Should you have further questions, please feel free to contact the undersigned at 905-823-8500 or ahmedn@mmm.ca.

Yours truly, MMM Group Limited

Neil Ahmed, P.Eng. Project Manager

MARLI

From: Neil Ahmed
Sent: July-04-15 5:17 PM

To: Katherine Jim; Stefan Sirianni

Subject: Fwd: EA Project - Trafalgar Road, Halton Hills

Neil

Begin forwarded message:

From:

Date: July 3, 2015 at 12:44:38 PM EDT

To: <a href="mailto:mmm.ca, <jeffrey.reid@halton.ca>
Subject: EA Project - Trafalgar Road, Halton Hills

Hello,

Our house is on Trafalgar Road between 15 side road and 17 side road in the small village of Stewarttown.

Alternative 2 is preferred. We have major concerns with Alternatives 1A 1B and 1C since Trafalgar Road between 15 Side Road and 17 Side Road make up a large part of Stewarttown's population. There are many residents that will be negatively impacted if the existing road is expanded into a 4 lane high traffic zone. Our home, small children, and pets will be directly affected during the construction of the road and also by the high traffic, noise and pollution associated with having a 4 lane road through a small village, and so close to homes. We have already seen the impact of the increasingly busy main road. Within this year (2015), a house near the corner of Trafalgar Road and 17 Side Road experienced a crash from a speeding vehicle. The vehicle crashed into one of the posts at the end of the driveway.

Alternatives 1A, 1B, and 1C pose a danger to animals and small children residing on Trafalgar Road. Space is limited in Alternatives 1A, 1B, and 1C for 4 lanes proposed and options such as a median, sidewalk, bicycle path, and residential water mains.

Having Trafalgar Road diverted to the West, which is currently not a highly residential area, will prevent distruptions to traffic along current Trafalgar Road during construction. The property value of our houses in Stewartstown will decrease with a 4 lane high traffic road since it would be in such close proximity to the existing homes.

I am in favour of Alternative 2. I can be reached at discussions.

for any further questions or

Thanks,



MMM Group Limited 2655 North Sheridan Way, Suite 300

Mississauga, ON Canada L5K 2P8 t: 905.823.8500 | f: 905.823.8503

www.mmmgrouplimited.com

August 20, 2015



Re: Trafalgar Road (Regional Road 3) Transportation Corridor Improvements Steeles Avenue (Regional Road 8) to Highway 7 Class Environmental Assessment Study Halton Region

Dear

On behalf of Halton Region, we would like to thank you for providing your comments to the Project Team for the above-noted study.

Your preference for Alternatives 2 and 3 has been noted. While Alternatives 2 and 3 as bypass corridors would have fewer residential impacts (particularly along the existing Trafalgar Road corridor), the analysis and evaluation completed took into consideration a variety of factors related to socio-economic environment, cultural environment, natural environment, transportation, as well as cost and constructability. The analysis and evaluation was carried out based on input from specialists in the respective areas and have been reviewed with relevant technical agencies. It is recognized that all the alignment alternatives being considered would have varying degrees of impacts associated with each factor group; however the preferred alternative was selected based on the best balance amongst all the factor groups. Alternative 1 (i.e. widening along existing Trafalgar Road) has been identified as the technically preferred alternative. While this alternative would mean a widened road through Stewarttown, it would also provide the community with a much needed grade separation at the CN Rail crossing, as well as active transportation facilities such as on-street bike lanes and a multiuse path. This Active Transportation infrastructure would provide an increase to pedestrian and driver safety within Stewarttown, and provide the community with viable transportation alternatives to driving. Safety is the top concern of Halton Region. The next phase of the project will focus on refinements to the plan, selection of a preference from Alternatives 1A, 1B or 1C and the preliminary design of that alternative and associated mitigation measures to accommodate some of the community impacts that it represents. During this stage, issues related to speed, safety and property access along the corridor will be addressed. The current proposal includes improving the road grades to be less lengthy and less steep - which will improve road safety. The Project Team will be working closely with property owners and the community at large to help improve what many others have expressed is a major concern in the area. Halton Region has initiatives in place to ensure that well water quality is checked and maintained before, during and after construction. Methods of reducing salt runoff from roadways may be examined as part of the next phase as well. If you are interested in further details regarding

the aforementioned analysis and evaluation please feel free to contact the Project Team for further information.

Thank you for your interest in the Trafalgar Road Class EA Study. Should you have further questions, please feel free to contact the undersigned at 905-823-8500 or ahmedn@mmm.ca.

Yours truly, MMM Group Limited

Neil Ahmed, P.Eng. Project Manager

MARLI

From:

Sent: To: June-30-15 6:36 PM

Reid, Jeffrey

Subject:

Fw: Trafalgar Road Comment Sheet Halton Hills

From:

Sent: Tuesday, 30 June 2015 18:00

To: AhmedN@mmm.ca

We wish to draw your attention towards our concern with the widening of Trafalgar Road through Stewarttown.

It seems there has been no consideration for the few houses at the bottom of Trafalgar Road, our's number and our surrounding neighbours.

We understand that there has been propsed an alternative route in an area where it is farmland and few houses.

We strongly urge you to reconsider that proposal.

We are seriously concerned about the impact with more traffic, the increase of gravel truck and tractor trailer's to our property.

At time's the vibration's are so severe our window's and hanging light's move, so what is happening to the foundation of the house.

The excessive speed is absolutley ridiculious, as it is now, at times to get out of our laneway is almost impossible due to the number of vehicles and the speed at which everyone travels.

The police presence is almost nil, we have always noticed when they are present it is on the week-end's, not when the large trucks are flying past.

There is a speed sign to signal speed at which people are driving but it appear's that everyone is immune to those sign's, what a wastle of tax payer's money.

The traffic now is so heavy that it is almost impossible to make a left hand turn into our driveway.

There has already been serious accident's in front of our house, myself, making a turn into my driveway and hit from behind in a pick up that was damaged down the right side and the vehicle that hit me had to go up and over the curb as to not push me into oncoming traffic. On the three alternative routes there is no indication of a left turn lane availabe to serve this problem.

Our son, was rear ended as well, in his BMW and his car was a complete right off, also having him and his partner go to therapy for quite some time.

Also other occasion's, a gentleman driving an SUV ended up on the roof of his vehicle approximately 10 feet from our front door. A young girl unfortunately died, hitting one of the tree's on our property and due to excess speed went through the windshield of her vehicle, with the car bursting in flames.

Our neighbour's have had incidences as well.

Not only is the traffic a concern, we are on a well, which is close to Trafalgar Road and is already at a risk of contamination. The water has been tested as not safe to drink ever since the widening of the road took place back in --- .

In the winter the salt that is used on the roads effects the taste even in cooking, which is also a health concern..

In closing, every time we speak to someone from the Region we are reminded of the natural environment sensitive area's a by pass of the village would impact on the frogs and fish. There seems to be no consideration of the environmental impact of the 28 homes and families that will have to contend with 100km per hour traffic passing, as close as 20-25 feet from their front door's.



MMM Group Limited

2655 North Sheridan Way, Sulte 300 Mississauga, ON Canada L5K 2P8 t: 905.823.8500 | f: 905.823.8503

www.mmmgrouplimited.com

August 20, 2015

Re: Trafalgar Road (Regional Road 3) Transportation Corridor Improvements Steeles Avenue (Regional Road 8) to Highway 7 Class Environmental Assessment Study Halton Region

Dear

On behalf of Halton Region, we would like to thank you for providing your comments to the Project Team for the above-noted study.

Halton Region supports the use of active transportation facilities throughout the Region, as demonstrated through the proposed Active Transportation Master Plan. Multi-use paths are proposed on Trafalgar Road as part of the roadways improvements, which would encourage residents to access Trafalgar Sports Park by walking or cycling.

Sidewalks on Maple Avenue are under the jurisdiction of the Town of Halton Hills. Your comment will be forwarded to Town staff.

Thank you for your interest in the Trafalgar Road Class EA Study. Should you have further questions, please feel free to contact the undersigned at 905-823-8500 or ahmedn@mmm.ca.

Yours truly, MMM Group Limited

MALLI

Neil Ahmed, P.Eng. Project Manager

From:

Sent: June-26-15 9:24 AM

To:

Subject: Sidewalks to the TSP?

Reid, Jeffrey

Mr Jeffrey Reid,

Many Georgetown residents are forced to take cars to Trafalgar Sports Park (TSP) when they would prefer to ride their bike or walk. It is a shame that we are forced to increase air pollution and decrease physical activity, by using cars. Will we have to wait for this project before sidewalks will be installed on Maple Ave. from the Civic Centre to TSP? I can't imagine that pedestrian traffic was not considered before building TSP.

Regards.

From: Reid, Jeffrey <Jeffrey.Reid@halton.ca>

Sent: June-23-15 1:18 PM

To:

Cc: Katherine Jim; Stefan Sirianni; Monaghan, Patrick

Subject: RE: Trafalgar Road EA

Categories: Print and File / Update Comment Sheet

Ms.

Thank-you for your email regarding the Trafalgar Road Class Environmental Assessment (EA) Study from Steeles Avenue to Highway 7, within the Town of Halton Hills.

You will now be included on the Trafalgar Road mailing list and will automatically receive direct notification for any upcoming public meetings or notices.

The deadline for submitting comments is Friday, July 3, regarding the information presented as last week's meeting. Please find below, the link to the project page and all information is available.

http://www.halton.ca/cms/One.aspx?portalId=8310&pageId=116135

I encourage you to submit comments, where you can email myself directly. Lastly, the Trafalgar Road Project Team has indicated that our preferred alternative is Alternative 1 (widening along existing Trafalgar Road). We are now going to focus our efforts along existing Trafalgar Road and will not be pursuing either By-Pass Options (Alternatives 2 or 3).

I hope this helps and please do not hesitate to contact me if you have any additional comments.

Thanks,

Jeff

Jeffrey Reid, C.E.T. | 905.825.6000 x 7920 Acting Supervisor – Transportation Planning | Infrastructure Planning & Policy



From:

Sent: Monday, June 22, 2015 9:42 AM

To: Reid, Jeffrey

Subject: Trafalgar Road EA

I am the President of the Georgetown Soccer Club and would like to join the mailing list for updates on the Trafalgar Road

I do have concerns about Option 2 and 3 as both would impact soccer fields and our clubhouse at Devereaux House. Is there a deadline for submitting to the EA and is there a preferred way to go about submitting concerns?

Have a great day



MMM Group Limited

2655 North Sheridan Way, Suite 300 Mississauga, ON Canada L5K 2P8 t: 905.823.8500 | f: 905.823.8503

www.mmmgrouplimited.com

August 20, 2015

Megan DeVries megan.devries@newcreditfirstnation.com

Re: Trafalgar Road (Regional Road 3) Transportation Corridor Improvements Steeles Avenue (Regional Road 8) to Highway 7 Class Environmental Assessment Study Halton Region

Dear Ms. DeVries.

On behalf of Halton Region, we would like to thank you for providing your comments to the Project Team for the above-noted study.

Thank-you for your letter of concern dated July 3, 2015. The Project Team has noted your comments and will continue to work with MNCFN as required as the project progresses. The archaeology and cultural heritage assessment have been completed and will be documented as part of the ESR. MNCFN will be notified of the filing of the ESR at that time.

Thank you for your interest in the Trafalgar Road Class EA Study. Should you have further questions, please feel free to contact the undersigned at 905-823-8500 or ahmedn@mmm.ca.

Yours truly, MMM Group Limited

MARL

Neil Ahmed, P.Eng. Project Manager

From: Megan DeVries [mailto:Megan.DeVries@newcreditfirstnation.com]

Sent: Friday, July 03, 2015 2:29 PM

To: Reid, Jeffrey Cc: Fawn Sault

Subject: MNCFN Response re: Trafalgar Road Class EA Study

Hello Mr. Reid,

Thank you for the notification sent to Mississaugas of the New Credit First Nation [MNCFN] regarding the proposed Trafalgar Road Class EA Study. We have reviewed the document you have provided and determined that, at this time, MNCFN has a **low level** of concern about the project. Please see the attached letter for more information.

Respectfully, we ask that you immediately notify MNCFN if there are any changes to the project which may impact MNCFN's interests. Additionally, MNCFN requests a copy of all associated environmental and/or archaeological reports. Furthermore, MNCFN employs Field Liaison Representatives who **must** be on location whenever any fieldwork for environmental and/or archaeological assessments is undertaken. If additional work is scheduled, please notify us as soon as possible so that we may work together to discuss and arrange for MNCFN's participation.

Sincerely,

Megan DeVries, M.A.
Archaeological Coordinator
Department of Consultation and Accommodation
Mississaugas of the New Credit First Nation

Phone: (905) 768-4260 Cell: (289) 527-2763

Email: megan.devries@newcreditfirstnation.com

This e-mail and any files transmitted with it are confidential and intended solely for the use of the individual or entity to whom they are addressed. If you are not the intended recipient, you are notified that disclosing, copying, distributing or taking any action in reliance on the contents of this information is strictly prohibited. Please note that any views or opinions presented in this e-mail are solely those of the author and do not necessarily represent those of the Mississaugas of the New Credit First Nation.



July 3rd, 2015

Jeffrey Reid Senior Transportation Planner Halton Region 1151 Bronte Road, Oakville ON, L6M 3L1

Dear Mr. Reid,

Thank you for your notification on the Trafalgar Road (Regional Road 3) Transportation Corridor Improvements dated June 2nd, 2015. Mississauga of the New Credit First Nation has various treaty rights across its traditional territory, including the area contemplated by your project. For further information, please see our website, http://www.newcreditfirstnation.com/. MNCFN continues to exercise treaty rights which include, but are not limited to, rights to harvest, fish, trap and gather species of plants, animals and insects for any purpose including for food, social, ceremonial, trade and exchange purposes. The MNCFN also has the right to use the water and resources from the rivers, creeks and lands across the MCNFN traditional territory.

At this time, MNCFN does not have a high level of concern regarding the proposed project. However, MNCFN requests that you continue to notify us about the status of the project. In addition, we respectfully ask you to immediately notify us if there are any changes to the project which may impact MNCFN's interests and that you please provide us with a copy of all associated environmental and archaeology reports. This includes, but is not limited to changes related to the scope of work and expected archaeological and environmental impacts.

Additionally, MNCFN employs Field Liaison Representatives ("FLRs") to act as official representatives of the community and who are answerable to MNCFN Chief and Council through the Department of Consultation and Accommodation. The FLRs' mandate is to ensure that MNCFN's perspectives and priorities are considered in the field and to enable MNCFN to provide timely, relevant, and meaningful comment on the Project. Therefore, it is MNCFN policy that FLRs are on location whenever any fieldwork for environmental and/or archaeological assessments is undertaken. It is expected that the proponent will cover the

costs of this FLR participation in the fieldwork. Please also provide the contact information of the person, or consultant, in charge of organizing this work so they may facilitate the participation of the MNCFN FLRs.

Nothing in this letter, pursuant to section 25 of the Charter of Rights and Freedoms, shall be construed so as to abrogate or derogate from the protection provided for MNCFN's existing Aboriginal or Treaty rights as recognized by section 35 of the Constitution Act 1982, the Royal Proclamation of October 7, 1763, and any rights or freedoms that now exist by way of land claim settlement agreements or may be so acquired.

Nothing in this letter shall be construed as to affect the Aboriginal or Treaty rights and hence shall not limit any consultation and accommodation owed to MNCFN by the Crown or any proponent, as recognized by section 35 of the Constitution Act, 1982, of any other First Nation.

MNCFN reserves the right in relation to any development project or decision, to decide whether it supports a project and to: comment to regulators, participate in regulatory processes and hearings, seek intervener funding or status, or to challenge and seek remedies through the courts.

MNCFN expects all proponents to act according to the following best practices:

- Engage early in the planning process, before decisions are made
- Provide information in meaningful and understandable formats.
- Convey willingness to transparently describe the project and consider any MNCFN concerns.
- Recognize the significance of cultural activities and traditional practices of the MNCFN
- Demonstrate a respect for MNCFN knowledge and uses of land and resources.
- Understand the importance of youth and elders in First Nation communities.
- Act with honour, openness, transparency and respect.
- Be prepared to listen and allow time for meaningful discussion.

Sincerely,

Fawn D. Sault

Consultation Manager

MNCFN Department of Consultation and Accommodation



MMM Group Limited

2655 North Sheridan Way, Suite 300 Mississauga, ON Canada L5K 2P8 1: 905.823.8500 | f: 905.823.8503

www.mmmgrouplimited.com

August 20, 2015

Re: Trafalgar Road (Regional Road 3) Transportation Corridor Improvements Steeles Avenue (Regional Road 8) to Highway 7 Class Environmental Assessment Study Halton Region

Dear I

On behalf of Halton Region, we would like to thank you for providing your comments to the Project Team for the above-noted study.

Your support regarding the proposed improvements to the Lindsay Court access has been noted. Discussions between the Project Team and The MTO regarding a Highway 7 / Lindsay Court access are ongoing. Resolving existing sightlines issues at the Lindsay Court / Trafalgar Road access is of high priority and will be examined further in the next stage of the design process.

Thank you for your interest in the Trafalgar Road Class EA Study. Should you have further questions, please feel free to contact the undersigned at 905-823-8500 or ahmedn@mmm.ca.

Yours truly, MMM Group Limited

Neil Ahmed, P.Eng. Project Manager

From:

Sent: Monday, July 13, 2015 10:41 AM To: Jakaitis, Alicia

Subject: Lindsay Court Trafalgar Road EA PIC Comment Letter (Our #110-3208)

Hi Alicia,

Thanks for meeting with us the other day on the Trafalgar Road EA. As promised, here is a comment letter to assist the EA process and decisions.

Please feel free to call me with any questions on the letter. Thanks,



ASSOCIATE 2800 High Point Drive, Suite 100 Milton, ON L9T 6P4 tel 905 875 0026 | fax 905 875 4915 cfcrozier.ca

JULY 10, 2015

PROJECT NO: 110-3208

SENT VIA: EMAIL

Planning Services Region of Halton 1151 Bronte Road Oakville, Ontario L6M 3L1

Attention: Ms. Alicia Jakaitis

RE: TRAFALGAR ROAD TRANSPORTATION CORRIDOR IMPROVEMENTS

ENVIRONMENTAL ASSESSMENT PUBLIC INFORMATION CENTRE #2

Dear Alicia,

Crozier & Associates has been retained by the consulting services in regards to a proposed residential development on Lindsay Court. We have also been asked to provide comments on the above-noted EA.

This letter provides comment on the Trafalgar Road corridor improvements presented at the second Public Information Centre on June 17, 2025.

At the above noted PIC Alternatives 1A, 1B and 1C were identified as being preferred. These alternatives share a common treatment of Lindsay Court, namely the closing of the Lindsay Court; intersection with Trafalgar Road; and a new intersection of Lindsay Court with Highway 7 to maintain access to the wider public road system.

We support this preferred access arrangement for Lindsay Court for the following reasons.

- The closing of the Lindsay Court and Trafalgar Road intersection will improve sight lines for Lindsay Court.
- 2. Sight distance at a new intersection of Lindsay Court and Highway 7 will allow for turning sight distance in excess of minimums established by road design guidelines.

Thus, the preferred access arrangement for Lindsay Court will result in improved safety for the existing users of Lindsay Court. Whichever solution is selected the existing situation at Lindsay Court should be improved and not allowed to deteriorate.



In addition we offer the following comments:

- 1. We note that the preferred Lindsay Court access arrangement will require the approval of the Ministry of Transportation. Should MTO approval not be forthcoming, an alternate access arrangement that addresses the sight distance issues at the Lindsay Court/Trafalgar Road intersection will be required. If ultimately needed, this access arrangement should account for the proposed residential intensification of the Lindsay Court lands.
- 2. Given the sight distance issue at the Lindsay Court/Trafalgar Road intersection that presently exists, an interim solution to mitigate the issue should be implemented in advance of implementation of the future Environmental Assessment recommendations.
- 3. As part of works to support the planning applications being advanced for lands on Lindsay Court, the attached access configuration was prepared. We recommend this configuration be adopted as the preferred location of the new Lindsay Court intersection with Highway 7. The location is equidistant between the adjacent intersections of Trafalgar Road and Banting Road with Highway 7, provides greater sight distance to the west than a location further east, and allows for the most efficient development of the Lindsay Court lands.

We appreciate the opportunity to provide comment on this environmental assessment, and would be pleased to meet with the EA project team to discuss this further. Please feel free to contact the undersigned for any further information.

Yours truly,

C.F. CROZIER & ASSOCIATES INC.



Associate

C.C.

J:\100\110 - Schnarr\3208 - 13758 Highway 7\Letters\2015 07.07 PIC Response.doc

