#### Recommended Region of Halton Official Plan Amendment No. XX

#### **Introductory Statement**

All of this part of the document constitutes Amendment No. XX to the Halton Region Official Plan (1995).

#### **DETAILS OF THE AMENDMENT**

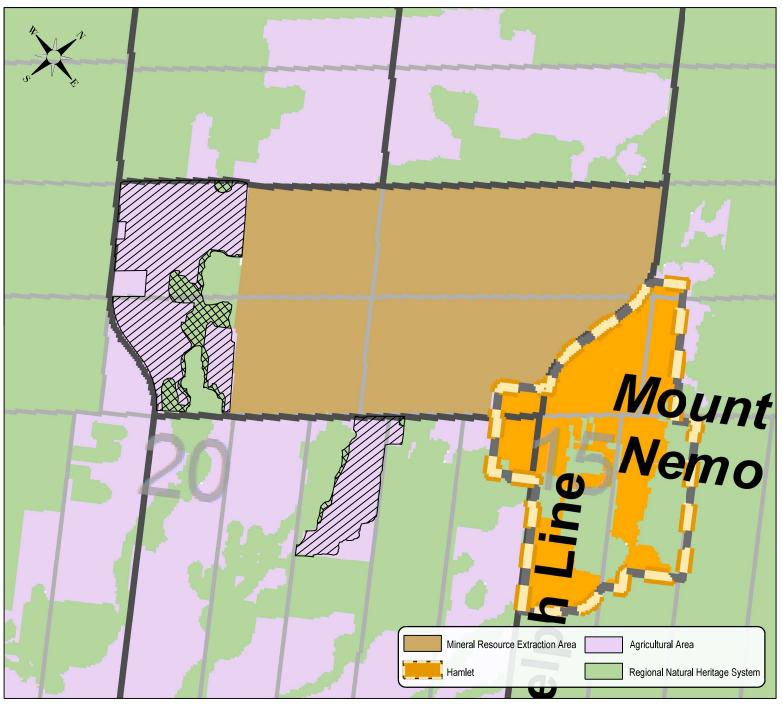
This Amendment consists of six (6) items;

- Item 1. That Region of Halton Official Plan Map 1 Regional Structure, is hereby amended by redesignating 78.3 hectares of land legally described as Part of Lots 1 and 2, Concession 2 and Part of Lots 17 and 18, Concession 2 NDS (former geographic Township of Nelson), City of Burlington, Region of Halton from "Agricultural Area" and "Regional Natural Heritage System" to "Mineral Resource Extraction Area" as shown in Schedule "A" attached hereto and forming Part of this Amendment;
- Item 2. That Region of Halton Official Plan Map 1A Provincial Plan Areas & Land Use Designations, is hereby amended by redesignating 78.3 hectares of land legally described as Part of Lots 1 and 2, Concession 2 and Part of Lots 17 and 18, Concession 2 NDS (former geographic Township of Nelson), City of Burlington, Region of Halton from "Escarpment Rural Area" to "Escarpment Mineral Resource Extraction Area" as shown in Schedule "B" attached hereto and forming Part of this Amendment;
- Item 3. That Region of Halton Official Plan Map 1D Municipal Wellhead Protection Zones, is hereby amended by designating 78.3 hectares of land legally described as Part of Lots 1 and 2, Concession 2 and Part of Lots 17 and 18, Concession 2 NDS (former geographic Township of Nelson), City of Burlington, Region of Halton as "Mineral Resource Extraction Area" as shown in Schedule "C" attached hereto and forming Part of this Amendment;
- Item 4. That Region of Halton Official Plan Map 1E Agricultural System and Settlement Areas, is hereby amended by redesignating 78.3 hectares of land legally described as Part of Lots 1 and 2, Concession 2 and Part of Lots 17 and 18, Concession 2 NDS (former geographic Township of Nelson), City of Burlington, Region of Halton currently designated to "Prime Agricultural Area" or otherwise not designated to "Mineral Resource Extraction Area" as shown in Schedule "D" attached hereto and forming Part of this Amendment;
- Item 5. That Region of Halton Official Plan Map 1F Identified Mineral Resource Areas, is hereby amended by redesignating 78.3 hectares of land legally described as Part of Lots 1 and 2, Concession 2 and Part of Lots 17 and 18, Concession 2 NDS (former geographic Township of Nelson), City of

Burlington, Region of Halton to "Mineral Resource Extraction Area" as shown in Schedule "E" attached hereto and forming Part of this Amendment; and

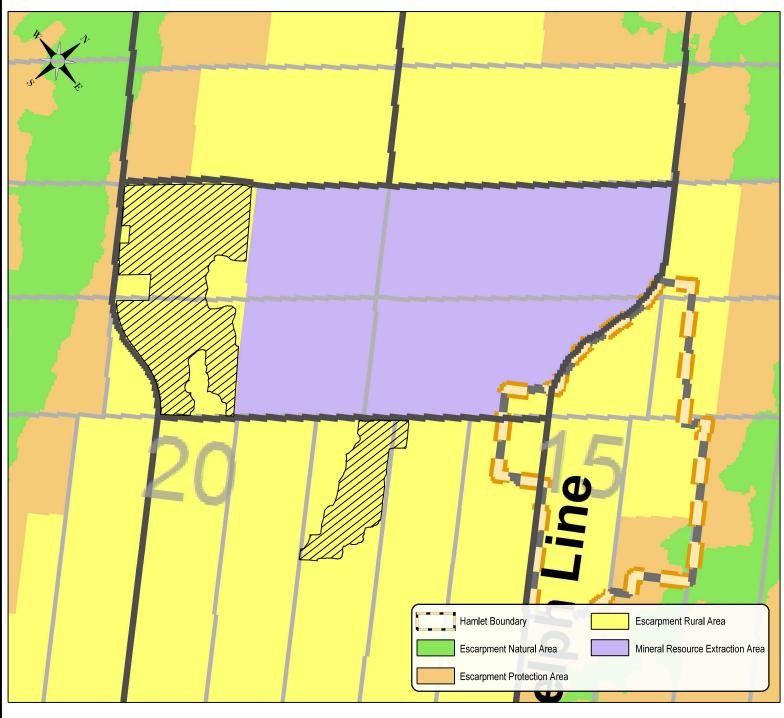
Item 6. That Region of Halton Official Plan Map 1G – Key Features within the Greenbelt and Regional Natural Heritage Systems, is hereby amended by redesignating 78.3 hectares of land legally described as Part of Lots 1 and 2, Concession 2 and Part of Lots 17 and 18, Concession 2 NDS (former geographic Township of Nelson), City of Burlington, Region of Halton from "Prime Agricultural Areas" in the Natural Heritage System and "Key Features" to "Mineral Resource Extraction Area" as shown in Schedule "F" attached hereto and forming Part of this Amendment.

## Schedule 'A'



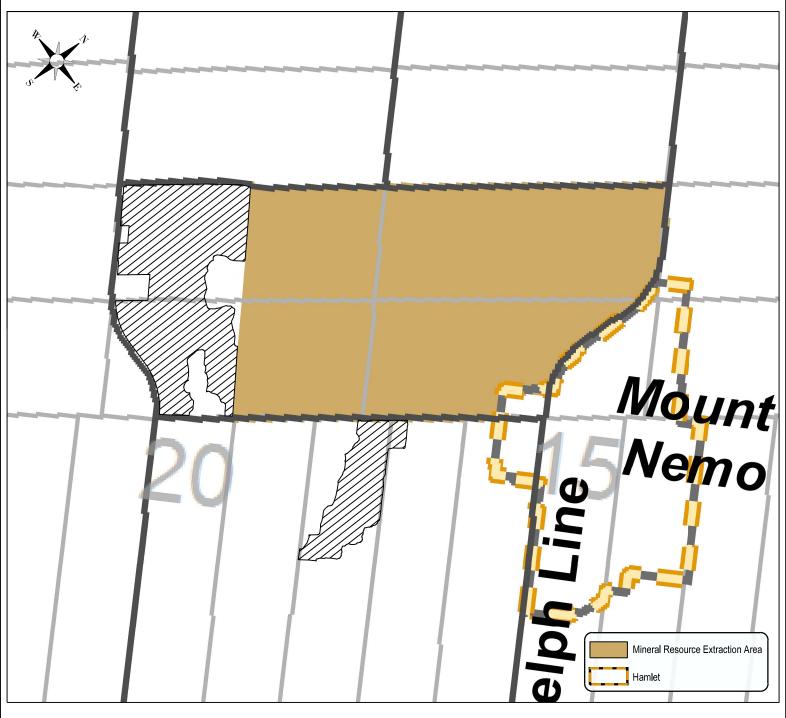
Land to be re-designated to Resource Extraction Area	rom Agricultural Area to Mineral	This is Schedule 'A' to Regional Official Plan Amendmen	t
Land to be re-designated to System to Mineral Resour	rom Regional Natural Heritage ce Extraction Area	Passed this day of	, 2020
		Regional Chair	
		Regional Clerk	

# Schedule 'B'



Land to be re-designated Mineral Resource Extrac	from Escarpment Rural Area to tion Area	This is Schedule 'B' to Regional Official Plan Amendmen	
		Passed this day of	, 202
		- 10L:	
		Regional Chair	
		Regional Clerk	

## Schedule 'C'



Land to be designated Mineral Resource Extraction Area

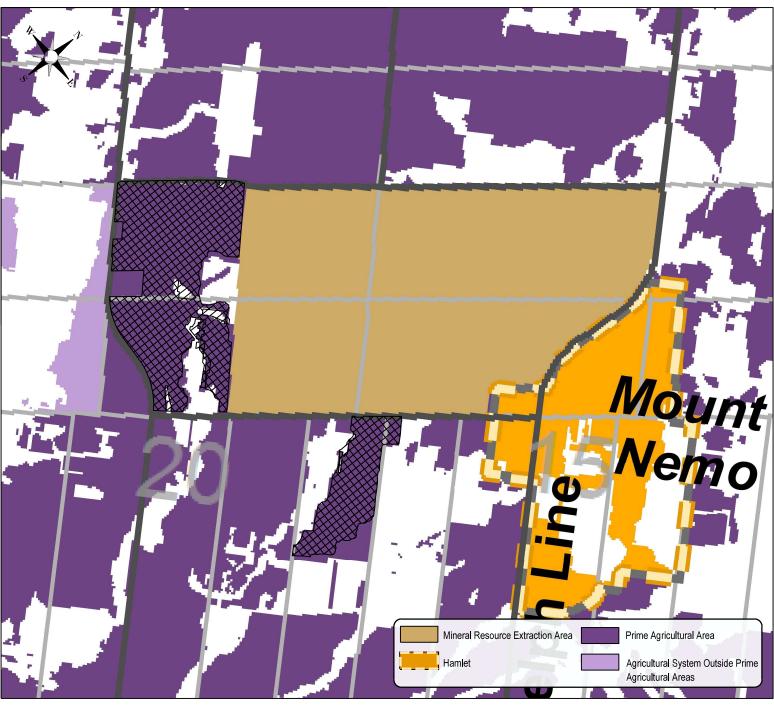
his is Schedule 'C' to	
Regional Official Plan Amendment	
Passed this day of,	2020
Regional Chair	
Regional Clerk	

## Schedule 'D'

Part Lots 1 & 2, Concession 2 and Part Lots 17 & 18, Concession 2 NDS (former geographic Township of Nelson)

City of Burlington

Region of Halton



$\mathbb{Z}$	
1	//////
$\angle$	

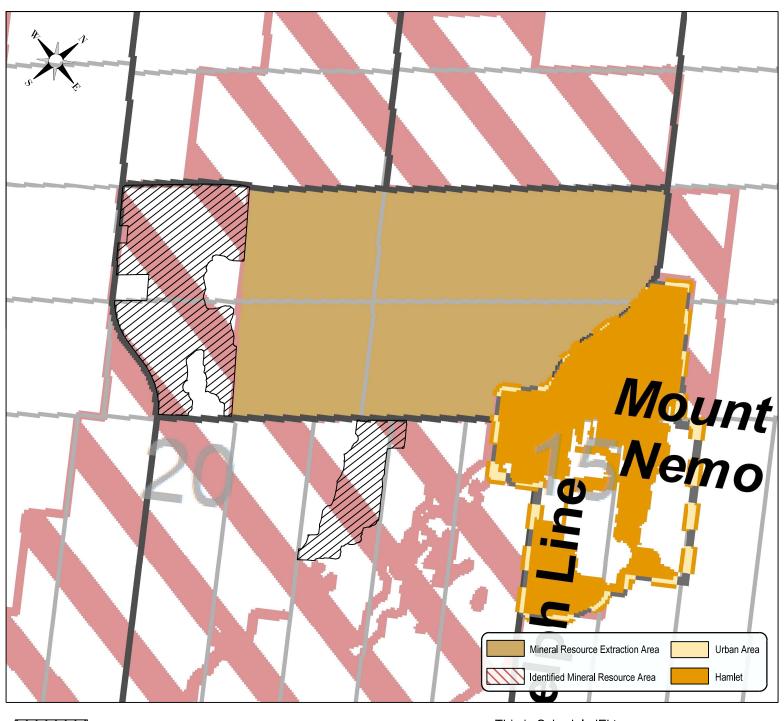
Land to be designated Mineral Resource Extraction Area



Land to be re-designated from Agricultural System Outside Prime Agricultural Area to Mineral Resource Extraction Area

This is Schedule 'D' to Regional Official Plan Amendment Passed this day of	, 2020
Regional Chair	
Regional Clerk	

## Schedule 'E'



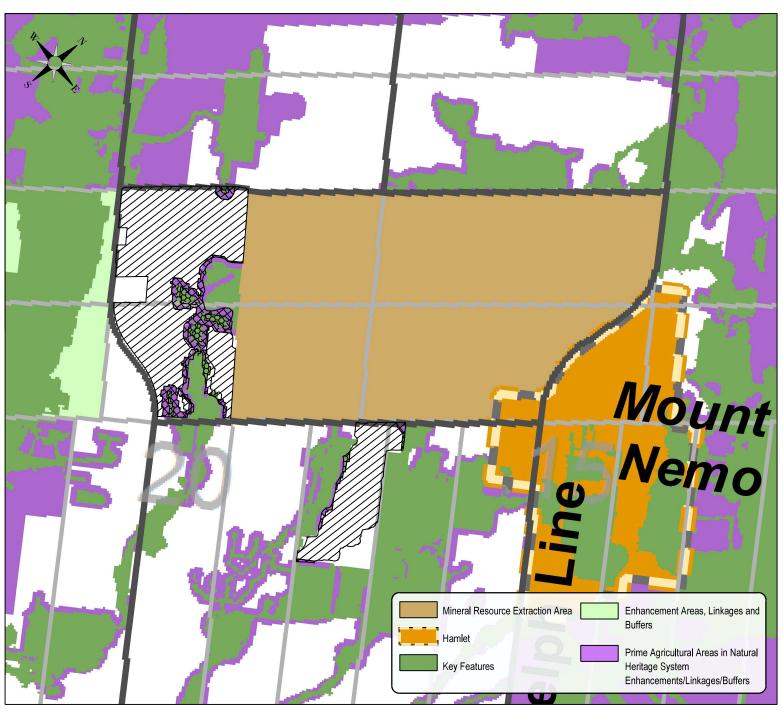
Land to be designated Mineral Resource Extraction Area	Regional Official Plan Amendment			
	Passed this day of	, 2020		
	Regional Chair			
	Regional Clerk			

## Schedule 'F'

Part Lots 1 & 2, Concession 2 and Part Lots 17 & 18, Concession 2 NDS (former geographic Township of Nelson)

City of Burlington

Region of Halton



Land	to be	desig	nated	d Min	eral	Res	ource	Extra	ction	Are
 										_

Land to be re-designated from Key Features to Mineral Resource Extraction Area

Land to be re-designated from Prime Agricultural Areas in Natural Heritage System Enhancements/Linkages/Buffers to Mineral Resource Extraction Area

inis is Schedule F to	
Regional Official Plan Amendment	
Passed this day of	, 2020
Regional Chair	
Regional Clerk	