Regional Official Plan Review North Aldershot Planning Area Public Information Session... We look forward to hearing from you

Halton.ca (311

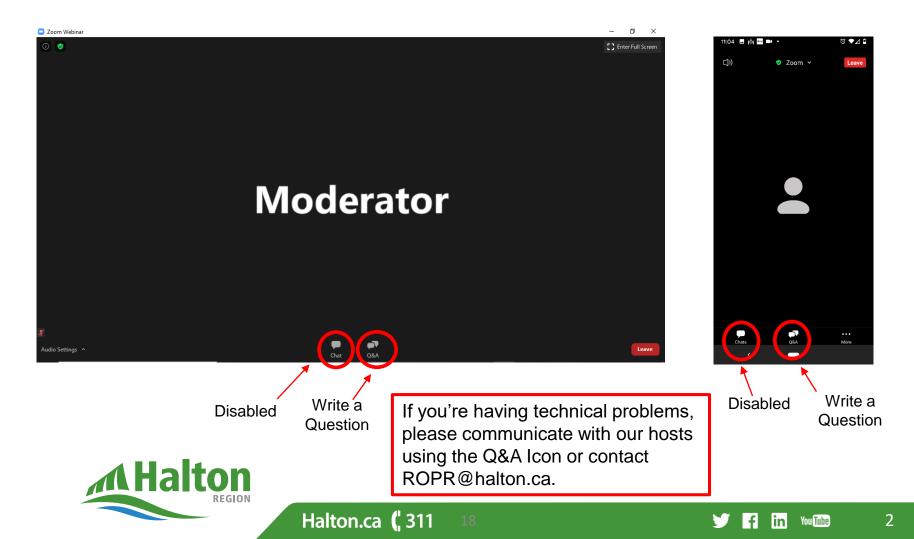
in You Tube



Zoom Meeting Functions - Attendees

Personal Computer

Smart Phone

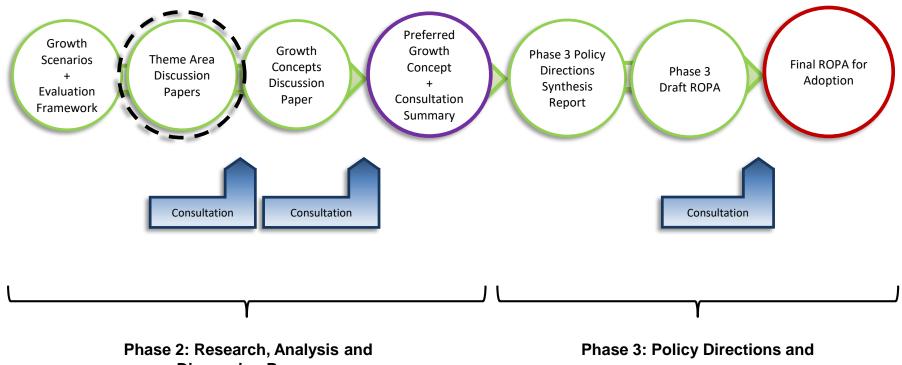


Regional Official Plan Review: North Aldershot Public Information Centre



in You Tube l fl

Current Regional Official Plan Review Status



Discussion Papers

Halton.ca (311

Official Plan Amendment

You Tube

in

l fl



Community Engagement

Virtual Public Information Centres (Start at 7pm):

- Sept. 3 Climate Change (*completed*)
- Sept. 9 North Aldershot Planning Area
- Sept.10 Regional Urban Structure / Integrated Growth Management Strategy
- Sept. 17 Agricultural and Rural System and Natural Heritage System

Website: www.halton.ca/ropr

• Download the 5 Discussion Papers

Halton.ca (311

Complete Questionnaires

Email: ropr@halton.ca

Telephone: 311





in

You Tube

Participant Poll #1

Where do you live in Halton Region?

- a) North Aldershot
- b) Outside North Aldershot, but a Burlington resident
- c) Milton, Halton Hills, or Oakville
- d) I do not live in Halton Region

What best describes your relationship with Halton Region?

- a) Resident
- b) Business Owner
- c) Member of the Development/Building Industry
- d) Non-Governmental Organization
- e) Local Municipal Government Partner
- f) Other



Participant Poll #1 - Results

Where do you live in Halton Region?

North Aldershot	(9) 35%
Outside of North Aldershot, but a Burlington Resident	(6) 23%
Milton, Halton Hills, or Oakville	(5) 10%
	(5) 19%
I do not live in Halton Region	(6) 23%
	(26 of 26 Votes) 100%
AHalton	Values rounded
REGION Halton ca (* 211	
Halton.ca (¦ 311	f in YouTube

Participant Poll #1 - Results

What best describes your relationship with Halton Region?

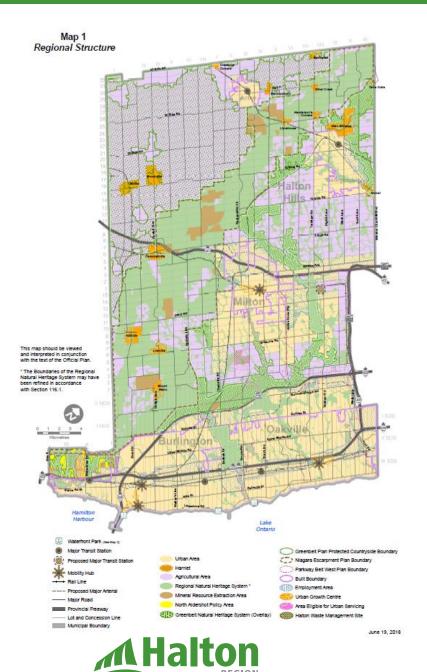
Resident	(7) 27%
Business Owner	(1) 4%
Member of the Development/Building Industry	(9) 34.5%
Non-Governmental Organization	(0) 0%
Local Municipal Partner	(1) 4%
Other	(8) 30.5%
Halton	(26 of 26 Votes) 100% Values rounded
Halton.ca (¦ 311	🎔 🖬 in You(Wee

What is the Regional Official Plan?



- Adopted by Council
- Long term Vision for Halton's physical form and community character
- Delivery of Regional services and responsibilities as set out in Planning Act, Municipal Act and other Provincial legislation





Halton.ca (311

- Regional Structure implements Halton's land use planning vision
- Settlement Areas, Agricultural System, Natural Heritage System
- Provincial Plan Areas
- Province requires Halton to designate lands for future growth

10

in

l fl

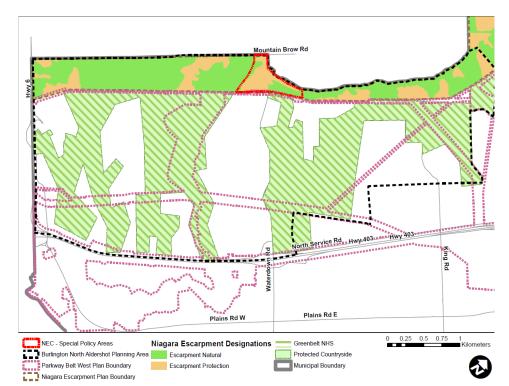
You Tube

Why Review the Regional Official Plan?



Provincial Policy Context North Aldershot Review

- Total Planning Area of North Aldershot is 1,365.30 hectares
- Approx. 75% of lands impacted by the policies of the Parkway Belt West Plan, the Niagara Escarpment Plan and the Greenbelt Plan.
- The policy framework of the Provincial Policy Statement, 2020 and the Growth Plan, 2019 apply to the entire area.



12

You Tube

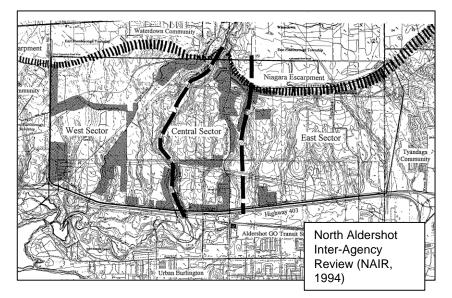
linl



Background North Aldershot Review

- Special Policy framework based on unique character, open space and NHS attributes.
- Predates last two Official Plan reviews and all current Provincial Plans and mapping.
- Region must review North Aldershot policies to ensure consistency and conformity to updated Provincial Policy Statement, Provincial Plans and mapping.

Halton.ca (311





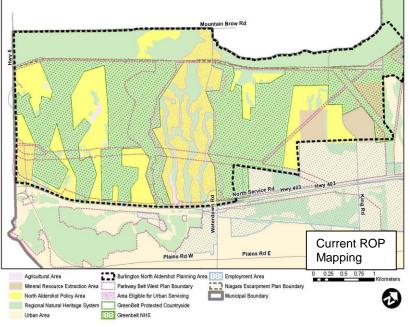
in

You Tube



Current Regional Official Plan North Aldershot Review

- Current Regional Official Plan Objectives:
 - Recognize and maintain the distinct and unique character of the North Aldershot area within the context of the surrounding built-up area; and,
 - Provide for a limited amount of development in certain locations while preserving significant natural areas and maintaining the predominantly rural and open space character of the landscape.
- Mutually Exclusive Land Use designation
- Policies provide for a range of limited uses in a number of land use designations that are unique to North Aldershot
- Identifies areas eligible for Urban Services subject to specific criteria




Considerations to Update Framework

Key drivers:

- 1. Provincial mapping of Natural Heritage System for the Growth Plan.
- 2. Defining rural areas as per the Growth Plan.
- 3. Accommodation and Form of Growth per Provincial Policy

Halton.ca (311



15

You Tube

in



Participant Poll #2

What are your interests in the North Aldershot Planning Area? (Multiple Choice)

- a) Growth and Development
- b) Impacts on the Rural area
- c) Interest in protection of Cootes to Escarpment Ecopark
- d) Environmental Protection and the Natural Heritage System
- e) All of the above



Participant Poll #2 - Results

What are your interests in the North Aldershot Planning Area? (Multiple Choice)

Halton.ca (311

Growth and Development (4) 10.5% Impacts on the Rural Area (5) 13% Interest in protection of Cootes to Escarpment Ecopark (6) 16% Environmental Protection and Natural Heritage System (8) 21% All of the above (11) 29% Other (4) 10.5%



(38 of 38 Votes) 100% Values rounded

in You Tube 7

Natural Heritage

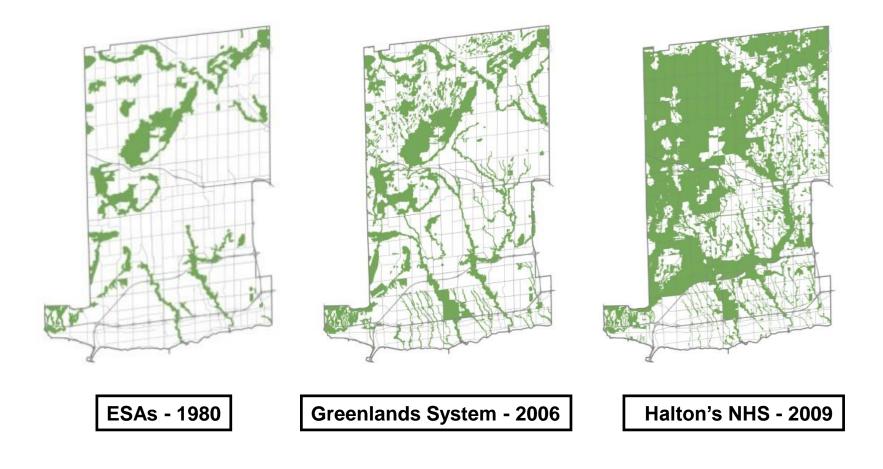
Phase 2 Discussion Paper

Halton.ca (311





Evolution of the Natural Heritage System



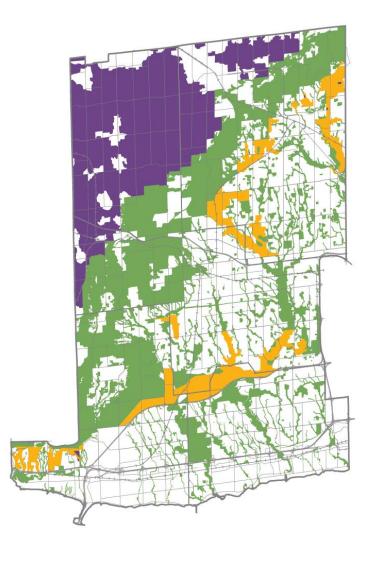


Halton.ca (311

Current Natural Heritage System Framework

Which Policies Apply Where?

- **Greenbelt NHS** policies apply north of the NEPA
- **Regional NHS** policies apply within and south of the NEPA
- In overlapping area, RNHS policies apply except where GBNHS is more restrictive.
- Key Features policy (s. 139.12) applies throughout the Region

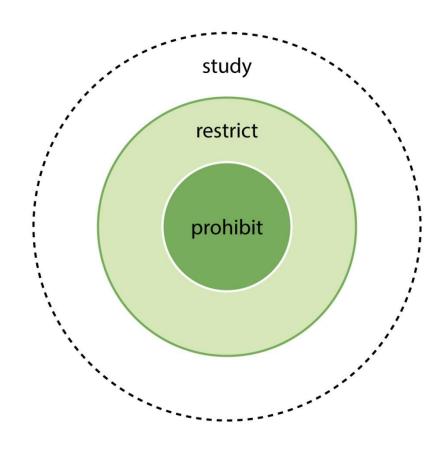




Current Natural Heritage System General Implementation

General Approach

- The NHS is implemented through:
 - prohibiting or restricting *development* and *site alteration* within and adjacent to the NHS; and
 - triggering an Environmental Impact Assessment (EIA), Sub-Watershed Study (SWS) or similar studies for *development* and *site alteration* within or adjacent to the NHS.
- The applicable policy framework depends on location within the NHS.





Regional Natural Heritage System Key Features (s. 115.3(1) & Map 1G)

Key Features (Mapped)



Image Source: Conservation Halton Loyalist Woods Forest & Wetland Restoration Project Fact Sheet

Image Source: Conservation Halton Kelso Quarry Lake Fish Habitat Creation Restoration Project Fact Sheet



Areas Outside the Key Features





Map 1G

Key Features (Not Mapped)

Significant Habitat of Endangered and Threatened Species



Image Source: https://www.ontario.ca/page/jeffersonsalamander-recovery-strategy





Image Source: https://www.letstalkhaltonhills.ca/11160 /widgets/61513/documents/37259/downl oad





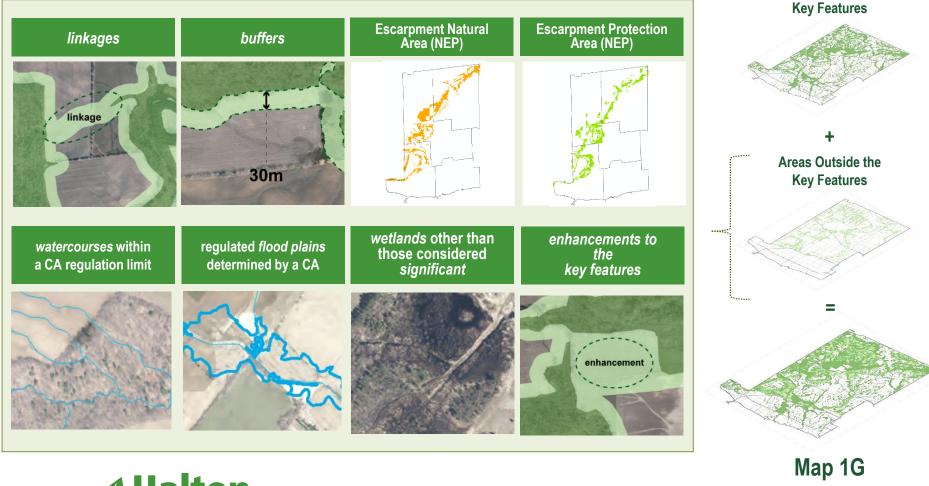
Image Source: https://hnpnc.com/site/wpcontent/uploads/2019/09/esquesing2019 _54_1.pdf







Regional Natural Heritage System Areas Outside the Key Features (s.115.3, 115.4 & Map 1G)



Halton.ca (311



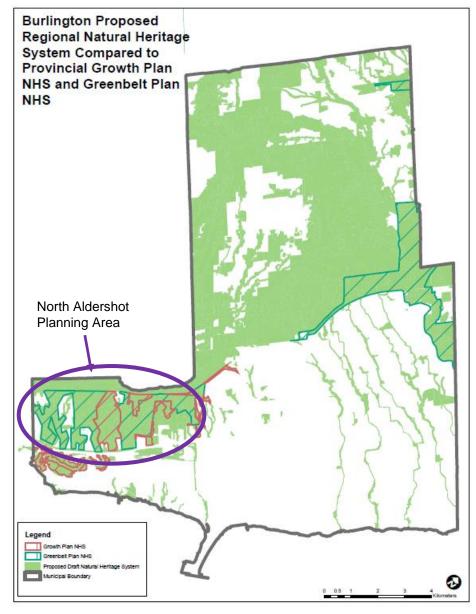


Mapping Updates Natural Heritage System

- Proposed refinements to NHS components to:
 - Better reflect provincial policies and guidelines to define the NHS;
 - Recognize Planning Act approvals and OMB Decisions;
 - Use of best available GIS base data information; and
 - Recognize Special Council Permits under Halton Tree-Bylaw and Staff On-site Refinements

Halton.ca (311

 A Quality Assurance/Quality Control (QA/QC) evaluation of the proposed draft 2019 RNHS



24

You Tube

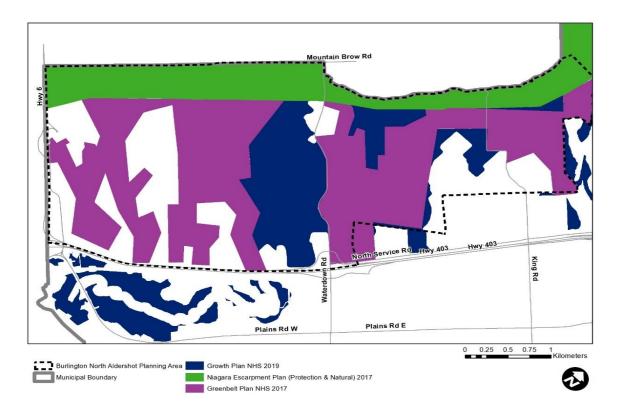
in



Growth Plan Natural Heritage System North Aldershot Review

Halton.ca (311

 Growth Plan, 2019 requirement to incorporate the Growth Plan Natural Heritage System in mapping and policy



in You Tube

| f|



Mapping Updates – North Aldershot Natural Heritage System (s. 3.2 of Natural Heritage Discussion Paper and Technical Memos)

Provincial Growth Plan Requirements:

- GIS mapping from the Province
- Full extent of the Growth Plan Natural Heritage System reviewed
- No recommendations for refinements to Growth Plan NHS
- Implement through the Regional Official Plan policies and mapping

Regional Natural Heritage System Refinements:

- Mapped Key Features updated – base layer mapping from Province and Conservation Halton, aerial photo imagery
- Areas Outside of Key Features – linkages and enhancement areas reviewed





Policy Updates Natural Heritage

- Changes to the Provincial Policy Statement and Provincial Plans.
- Introduction of a Water Resource System
- Buffers and Vegetation Protection Zones.
- Natural Hazards
- Drinking Water Source Protection
- Improvement or clarification on some of the existing natural heritage policies have been identified.



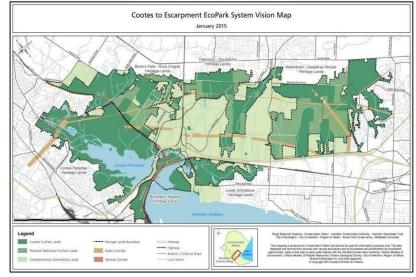




Cootes to Escarpment (C2E) EcoPark System Natural Heritage

- There are no policies currently in the ROP that recognize the EcoPark System to support its vision and implement the Management Plans
- As part of the ROPR, the Region is considering:
 - Inclusion of polices to encourage recognition of the C2E EcoPark System and continue support the collaboration of the C2E partnerships
 - Consideration of the Management Plans as part of environmental impact assessment

Halton.ca (311







Kerncliff Park - Burlington



Participant Poll #3

What do you value most about the natural heritage of North Aldershot? (Multiple Choice)

- a) Rivers, Streams and Creeks
- b) Ecological Stewardship of natural areas
- c) Escarpment views and vistas
- d) Habitat and Endangered Species protection
- e) Woodlands
- f) All of the above



Participant Poll #3 - Results

What do you value most about the natural heritage of North Aldershot? (Multiple Choice)

Halton.ca (311

Rivers, Streams, and Creeks	(5) 16%
Ecological Stewardship of natural areas	(1) 3%
Escarpment views and vistas	(2) 6.5%
Habitat and Endangered Species protection	(2) 6.5%
Woodlands	(2) 6.5%
All of the above	(19) 61.5%

(31 of 31 Votes) 100% Values rounded





Rural and Agricultural System Phase 2 Discussion Paper

Halton.ca (311





Policy Updates Rural and Agricultural System

- 1) Mapping and Designation of Prime Agricultural Areas
- 2) Agriculture Related Uses
- 3) On-Farm Diversified Uses
- 4) Cemeteries
- 5) Agricultural Impact Assessments (AIAs)
- 6) Special Needs Housing

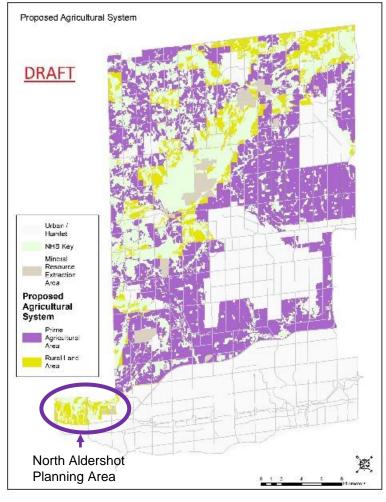






Mapping and Designation of Prime Agricultural Areas Rural and Agricultural System

- Provincial Agricultural System mapping (February 2018) identifies extent of prime agricultural areas in Halton Region
- Updated Provincial direction to identify Prime Agricultural Areas as a designation while also identifying Key Features
- Consideration should given to a preferred mapping update option
- Given Provincial Policy and environmental constraints, consideration should be given to identifying appropriate future land uses in the North Aldershot area.

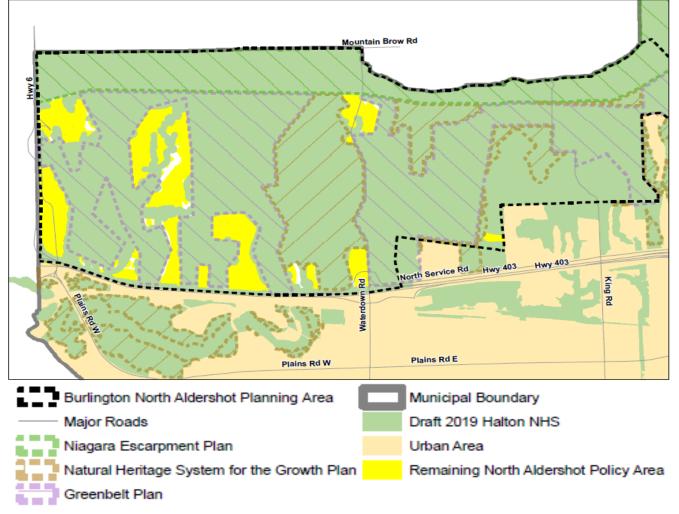




A Halton

Remaining Lands outside the Natural Heritage Systems

Halton.ca (311



34

in You Tube

l fl

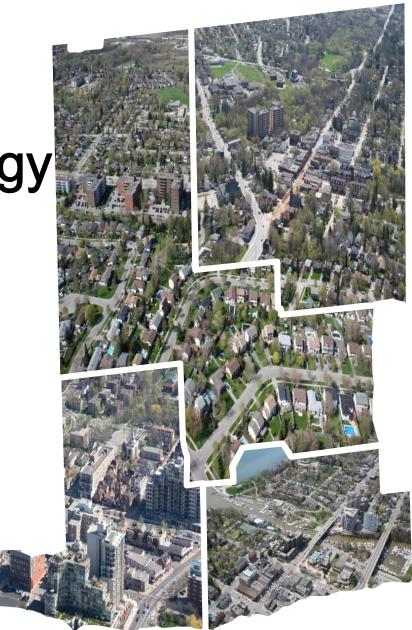


Integrated Growth Management Strategy

Halton.ca (311

Regional Urban Structure

Phase 2 Discussion Paper








Growth Plan Requirements Regional Urban Structure

- Integrated planning to accommodate population and employment forecasts on Schedule 3
- Intensification Strategy with minimum targets
- Designate all Employment Areas and establish minimum density targets
- Assess need and location for settlement boundary expansion





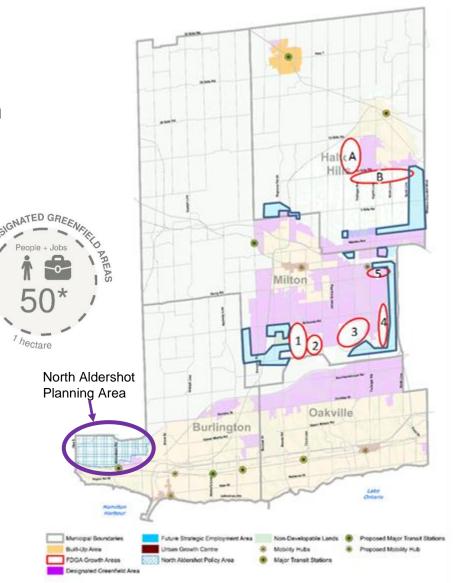
Jobs by 2051 must be planned for per the Growth Plan



Settlement Areas Regional Urban Structure

- Growth Plan (2020) requires Halton Region to identify Settlement Area boundaries and establish a minimum density target for the Designated Greenfield Area
 of the Region and the Local Municipalities
- Settlement Area boundary expansion may occur through a Municipal Comprehensive Review (with exceptions) by meeting policy tests

Halton.ca (311



*Minimum – alternative density targets may be prescribed according to existing context.



f in YouTube 37

Settlement Boundary Expansion Tests

- Ability to accommodate a full range of land uses to support the development of complete communities
- Sufficient capacity in existing or planned infrastructure
- Servicing financial impact and viability over the full life cycle
- Avoid potential negative impacts on watershed conditions and water resource system
- Avoid key hydrologic areas and the Natural Heritage System for the Growth Plan

Halton.ca (311

Avoid prime agricultural areas







Climate Change Phase 2 Discussion Paper

Halton.ca (311





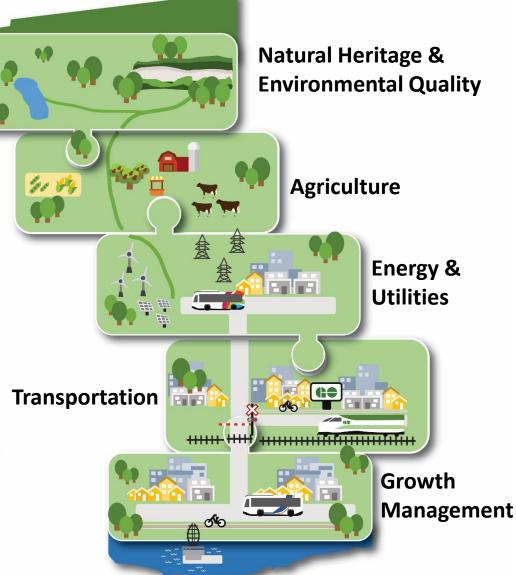
A Land Use Response Policy Areas

We are applying a "Climate Change Lens" to policies across the Regional Official Plan to affect the way we grow, move and live in Halton.



Halton.ca (311





40

You Tube

lin

Concluding Comments North Aldershot Planning Area

- The North Aldershot Planning Area Discussion Paper:
 - Outlines the changes in Provincial Policy guiding the Region's conformity requirement;
 - Presents the considerations to ensure and strengthen the longterm viability of the Natural Heritage System in the area, while providing a balanced approach to protecting agricultural and rural lands; and
 - Highlights the considerations to ensure effective growth management and servicing feasibility of the North Aldershot area.
- Intends to inform a fulsome and robust policy discussion, there are no predetermined conclusions.
- Facilitates the exploration of ideas in the context of broad public engagement, where all relevant options are explored.

Halton.ca (311

 Regional staff are currently engaging with members of the public, stakeholders, and partner agencies to gain input on ideas and options outlined in the Discussion Papers.



Community Engagement

Virtual Public Information Centres (Start at 7pm):

- Sept. 3 Climate Change (*completed*)
- Sept. 9 North Aldershot Planning Area
- Sept.10 Regional Urban Structure / Integrated Growth Management Strategy
- Sept. 17 Rural and Agricultural System, and Natural Heritage System

Website: www.halton.ca/ropr

• Download the 5 Discussion Papers

Halton.ca (311

Complete Questionnaires

Email: ropr@halton.ca

Telephone: 311





in

You Tube

We Want to Hear from You!

Karyn Poad Senior Planner, Transportation, Planning Services <u>Karyn.Poad@halton.ca</u>

Halton.ca (311

Website www.halton.ca/ropr

Email ropr@halton.ca

Telephone 311



43

You Tube

in



Questions?







Halton.ca 🕻 311

У f in YouTube 44

Community Engagement

Virtual Public Information Centres (Start at 7pm):

- Sept. 3 Climate Change (*completed*)
- Sept. 9 North Aldershot Planning Area
- Sept.10 Regional Urban Structure / Integrated Growth Management Strategy
- Sept. 17 Rural and Agricultural System, and Natural Heritage System

Website: www.halton.ca/ropr

• Download the 5 Discussion Papers

Halton.ca (311

Complete Questionnaires

Email: ropr@halton.ca

Telephone: 311





in

You Tube

We Want to Hear from You!

Karyn Poad Senior Planner, Transportation, Planning Services Karyn.Poad@halton.ca

Halton.ca (311

Website www.halton.ca/ropr

Email ropr@halton.ca

Telephone 311



You Tube

in

