

KITCHENER WOODBRIDGE LONDON KINGSTON BARRIE BURLINGTON

November 4, 2021

Cally Manning Ministry of Northern Development, Mines, Natural Resources and Forestry Integrated Aggregate Resources Section 300 Water St, 4th Floor Peterborough, ON K9J 3C7 Calinda.Manning@ontario.ca

Alexander Shulyarenko Ministry of the Environment, Conservation and Parks – Surface Water 5775 Yonge Street, 8th Floor North York, ON M2M 4J1 Alexander,Shulyarenko@ontario.ca

David Marriott Ministry of Agriculture, Food and Rural Affairs 6484 Wellington Road 7 - Unit 10 Elora, ON NOB 1S0 David.Marriott@ontario.ca

Joe Nethery

Halton Region 1151 Bronte Road Oakville, ON L6M 3L1 Joe.Nethery@halton.ca

Kellie McCormack Conservation Halton 2596 Britannia Road West Burlington, ON L7P 0G3 kmccormack@hrca.on.ca

Dear Sirs and Madam:

Delivered Via Electronic Mail and Courier

Mihran Aslanyan Ministry of the Environment, Conservation and Parks – Ground Water 5775 Yonge Street, 8th Floor North York, ON M2M 4J1 Mihran.Aslanyan@ontario.ca

Aurora McAllister Ministry of the Environment, Conservation and Parks – Species at Risk 5775 Yonge Street, 8th Floor North York, ON M2M 4J1 Aurora.McAllister@ontario.ca

Kyle Plas City of Burlington Community Planning Department 426 Brant Street Burlington, ON L7R 3Z6 Kyle.plas@burlington.ca

Joe Muller Niagara Escarpment Commission 232 Guelph Street Georgetown, ON L7G 4B1 Joe.Muller@ontario.ca

RE: Nelson Aggregate – Burlington Quarry Aggregate Resources Act Site Plan Amendment Application Part Lot 1 & 2, Concession 2, City of Burlington (Geographic Township of Nelson) Region of Halton – Licence Nos. 5499 and 5657 OUR FILE 9135D Nelson Aggregate Co. has filed a Site Plan Amendment Application to the Ministry of Northern Development, Mines, Natural Resources and Forestry (NDMNRF) to integrate the existing Burlington Quarry with the proposed Burlington Quarry Extension.

The following is a summary of the proposed Site Plan Amendment:

- 1) Adjacent to the proposed west extension, existing extractions limits in the existing quarry will be revised to allow for an integrated operation and rehabilitation design (e.g. removal of 15 metre setback);
- 2) Adding permissions for material extracted within the extension to be transported to the existing quarry for processing and shipping;
- 3) A new entrance/exit access ramp adjacent to No.2 Sideroad to transport material from the south extension into the existing quarry;
- 4) Requests for provincial overrides to facilitate an integrated operations and rehabilitation between the extension and existing quarry;
- 5) A revised rehabilitation plan to facilitate cohesive rehabilitation with the proposed quarry extension, changes to the final end use from a deep lake system to a shallow lake with surrounding lands including an agricultural area (14.5 ha);
- 6) Added noise attenuation recommendations identified through the quarry extension application process that relate to the existing quarry;
- 7) Updated site plan notes throughout drawings to address all changes, including proposed variations to the Control and Operation of Pit or Quarry (O. Reg. 244/97 Section 0.13); and
- 8) Minor housekeeping items.

In accordance with the direction from NDMNRF, please provide comments to the following:

Ministry of Northern Development,Brian ZemanMines, Natural Resources and ForestryMHBCIntegrated Aggregate Operations Section113 Collier Street4th Flr S, 300 Water St,Barrie, ON L4M 1H2Peterborough, ON K9J 3C7bzeman@mhbcplan.comARAApprovals@ontario.caArrie Addresse

NDMNRF have requested comments within 30 days and noted that comments by email are preferred. In accordance with this direction, please provide comments no later than **Wednesday**, **December 8**, **2021**.

In support of the proposed amendment, please find attached:

- Aggregate Resources Act Site Plan Amendment Forms
- Copy of the Proposed Site Plans for the Existing Burlington Quarry

In addition, a copy of the Proposed Site Plans for the Existing Burlington Quarry can also be found on <u>https://www.mtnemoquarrypark.com/copy-of-technical-documents</u>

If you have any questions or would like a meeting to discuss the proposed amendment, do not hesitate to contact the undersigned.

Yours truly, **MHBC**

Brian Zerman

Brian A. Zeman, BES, MCIP, RPP President

cc. Quinn Moyer, Nelson Aggregate Co. (email only) Peter Graham, Nelson Aggregate Co. (email only) Tecia White, Whitewater Hydrogeology Ltd. (email only)

Attachments:

- 1. ARA Site Plan Amendment Form for Licence 5499
- 2. ARA Site Plan Amendment Form for Licence 5657
- 3. Proposed Site Plans for the Existing Burlington Quarry

Attachment 1



Instructions

Applications for an Amendment

This form is to be completed by any licence or permit holder applying to the ministry to make a change to their licence, permit, or site plan under sections 13, 13.1, 13.2, 30.1, or 37.2 of the Act.

When notification is required, this form must be circulated with the amendment application package.

As part of an application for an amendment, the licensee or permittee must submit a sketch or a draft copy of an updated site plan or site plan pages to the ministry.

Following confirmation from the ministry that the proposed amendment is acceptable, the licensee or permittee must make changes to the site plan to reflect the noted changes and submit the updated site plan or site plan pages to the ministry for approval.

Following ministry approval, the licensee or permittee must include a description of the amendment and the date the amendment was approved on a schedule to the site plan and must forward the site plan to the ministry for their records.

Submit this form and any additional information online using the <u>Natural Resources Information Portal</u>. If you have any questions about using the Natural Resources Information Portal, contact <u>NRIP@ontario.ca</u>. If web access is unavailable, submit the form and additional information by mail to Integrated Aggregate Operations Section, Ministry of Natural Resources and Forestry, 300 Water Street, Peterborough ON K9J 3C7.

When an amendment requires consultation and you are participating in the *Aggregates Resources Act* (ARA) notification and consultation process, all personal information (PI) you provide may be subject to the *Freedom of Information and Protection of Privacy Act* (FIPPA), whether provided to the Applicant or MNRF at any point during the consultation process. The MNRF collects your PI under the authority of s.7, s. 11, s.13.1, s.23, s. 34, s. 35 and other provisions of the ARA and maintains it for the purposes of ensuring consultation and other requirements in the ARA are met. Under the authority of s. 11(2),s.13.1(3), s.23(7), s.35(2) of the ARA, your name and address will form part of the public record (that is available to the general public as described in s 37 of FIPPA) and will appear with your comments, unless you request in your submission that your name and address be kept confidential. If you have any questions about the collection and use of your personal information, please contact Ministry of Natural Resources and Forestry, Natural Resources Information and Support Centre (NRISC) 300 Water Street, Peterborough ON K9J 3C7. Toll free: 1-800-667-1940.

Section A: Site Identification

Licence/Permit ID Number * 5499

Licensee/Permittee Name * Nelson Aggregate Co.

Local Municipality City of Burlington

Upper Tier Municipality Region of Halton

Site Location (e.g. lot and concession, geographic township, 911 address) *

Part Lots 1 & 2, Concession 2 & 3 Geographic Township of Nelson City of Burlington **Regional Municipality of Halton**

Section B: Contact Information Last Name * First Name * Zeman Brian Telephone Number * Email 705-728-0045 bzeman@mhbcplan.com Extension 226 Address Street Name * PO Box Unit Number Street Number * 113 **Collier Street** Postal Code/Zip Code * City/Town * Country * Province/State *

Input all necessary information for correspondence See above for contact information.

I authorize the person named above to provide correspondence and proceed with amendments on my behalf.

V I authorize the person applying on my behalf to use their company name and address to be used for correspondence on behalf of the licensee/permittee during the site plan amendment process.

Ontario

Section C: Description of Amendment

Check the box that best represents the amendment that is the subject of this form. *

Canada

Amendment to lower the depth of extraction in an area of a licence or aggregate permit that does not allow extraction below the water table under section 13.1 or 37.2 of the Aggregate Resources Act

If selected, include technical reports, information and an updated site plan in your submission as described in Aggregate Resources of Ontario: Amendment Standards.

Amendment to expand a licence boundary into an adjacent road allowance under section 13.2 of the Act

If selected, ensure that technical reports, information and an updated site plan are attached in your submission as ٠ described in Aggregate Resources of Ontario: Amendment Standards.

Barrie

Middle Initial

L4M 1H2

Other amendments (not including Amendment Without Approval)

- The ministry may require the applicant to provide additional information.
- The ministry may direct you to circulate this form to organization(s) and individual(s) for comment(s).

Description *

1) Adjacent to the proposed west extension, existing extractions limits in the existing quarry will be revised to allow for an integrated operation and rehabilitation design (e.g. removal of 15 metre setback); 2) Adding permissions for material extracted within the extension to be transported to the existing quarry for processing and shipping; 3) A new entrance/exit access ramp adjacent to No.2 Sideroad to transport material from the south extension into the existing quarry; 4) Requests for provincial overrides to facilitate an integrated operations and rehabilitation between the extension and existing quarry; 5) A revised rehabilitation plan to facilitate cohesive rehabilitation with the proposed quarry extension, changes to the final end use from a deep lake system to a shallow lake with surrounding lands including an agricultural area (14.5 ha); 6) Added noise attenuation recommendations identified through the quarry extension application process that relate to the existing quarry; 7) Updated site plan notes throughout drawings to address all changes, including proposed variations to the Control and Operation of Pit or Quarry (O. Reg. 244/97 Section 0.13); and 8) Minor housekeeping items.

A copy of the revised site plans can be found on <u>https://www.mtnemoquarrypark.com/copy-of-technical-documents</u>. Click on "Proposed Existing Burlington Quarry Site Plan"

Provide reasons for	the site	plan amendme	ent request
---------------------	----------	--------------	-------------

To integrate the existing Burlington Quarry with proposed Burlington Quarry Extension.

Select all that apply *

Enclosed is a sketch/picture outlining proposed changes to the site plan.

Enclosed is a draft version of a page(s) of the site plan altered to demonstrate the desired changes to the site plan.

Final state of the second state of the second

First Name * Quinn
Date (yyyy/mm/dd) * 2021/10/26

Save Form

Print Form

Clear Form

Attachment 2



Instructions

Applications for an Amendment

This form is to be completed by any licence or permit holder applying to the ministry to make a change to their licence, permit, or site plan under sections 13, 13.1, 13.2, 30.1, or 37.2 of the Act.

When notification is required, this form must be circulated with the amendment application package.

As part of an application for an amendment, the licensee or permittee must submit a sketch or a draft copy of an updated site plan or site plan pages to the ministry.

Following confirmation from the ministry that the proposed amendment is acceptable, the licensee or permittee must make changes to the site plan to reflect the noted changes and submit the updated site plan or site plan pages to the ministry for approval.

Following ministry approval, the licensee or permittee must include a description of the amendment and the date the amendment was approved on a schedule to the site plan and must forward the site plan to the ministry for their records.

Submit this form and any additional information online using the <u>Natural Resources Information Portal</u>. If you have any questions about using the Natural Resources Information Portal, contact <u>NRIP@ontario.ca</u>. If web access is unavailable, submit the form and additional information by mail to Integrated Aggregate Operations Section, Ministry of Natural Resources and Forestry, 300 Water Street, Peterborough ON K9J 3C7.

When an amendment requires consultation and you are participating in the *Aggregates Resources Act* (ARA) notification and consultation process, all personal information (PI) you provide may be subject to the *Freedom of Information and Protection of Privacy Act* (FIPPA), whether provided to the Applicant or MNRF at any point during the consultation process. The MNRF collects your PI under the authority of s.7, s. 11, s.13.1, s.23, s. 34, s. 35 and other provisions of the ARA and maintains it for the purposes of ensuring consultation and other requirements in the ARA are met. Under the authority of s. 11(2),s.13.1(3), s.23(7), s.35(2) of the ARA, your name and address will form part of the public record (that is available to the general public as described in s 37 of FIPPA) and will appear with your comments, unless you request in your submission that your name and address be kept confidential. If you have any questions about the collection and use of your personal information, please contact Ministry of Natural Resources and Forestry, Natural Resources Information and Support Centre (NRISC) 300 Water Street, Peterborough ON K9J 3C7. Toll free: 1-800-667-1940.

Section A: Site Identification

Licence/Permit ID Number * 5657

Licensee/Permittee Name * Nelson Aggregate Co.

Local Municipality City of Burlington

Upper Tier Municipality Region of Halton

Site Location (e.g. lot and concession, geographic township, 911 address) *

Part Lots 1, Concession 3 Geographic Township of Nelson City of Burlington Regional Municipality of Halton

Section B: Contact Information

Last Name *				First Name *		Middle Initial
Zeman				Brian		
Telephone Number	*		Email			
705-728-0045	Extensio	n 226	bzeman@r	nhbcplan.com		
Address						
Unit Number	Street Number *	* Street Name *			PO E	Box
	113	Collier Stre	eet			
City/Town *		Country *		Province/State *	Posta	al Code/Zip Code *
Barrie		Canada		Ontario	L4M	1H2

Input all necessary information for correspondence See above for contact information.

✓ I authorize the person named above to provide correspondence and proceed with amendments on my behalf.

I authorize the person applying on my behalf to use their company name and address to be used for correspondence on behalf of the licensee/permittee during the site plan amendment process.

Section C: Description of Amendment

Check the box that best represents the amendment that is the subject of this form. *

Amendment to lower the depth of extraction in an area of a licence or aggregate permit that does not allow extraction below the water table under section 13.1 or 37.2 of the *Aggregate Resources Act*

• If selected, include technical reports, information and an updated site plan in your submission as described in Aggregate Resources of Ontario: Amendment Standards.

Amendment to expand a licence boundary into an adjacent road allowance under section 13.2 of the Act

• If selected, ensure that technical reports, information and an updated site plan are attached in your submission as described in *Aggregate Resources of Ontario: Amendment Standards*.

Other amendments (not including Amendment Without Approval)

- The ministry may require the applicant to provide additional information.
- The ministry may direct you to circulate this form to organization(s) and individual(s) for comment(s).

Description *

1) Adjacent to the proposed west extension, existing extractions limits in the existing quarry will be revised to allow for an integrated operation and rehabilitation design (e.g. removal of 15 metre setback); 2) Adding permissions for material extracted within the extension to be transported to the existing quarry for processing and shipping; 3) A new entrance/exit access ramp adjacent to No.2 Sideroad to transport material from the south extension into the existing quarry; 4) Requests for provincial overrides to facilitate an integrated operations and rehabilitation between the extension and existing quarry; 5) A revised rehabilitation plan to facilitate cohesive rehabilitation with the proposed quarry extension, changes to the final end use from a deep lake system to a shallow lake with surrounding lands including an agricultural area (14.5 ha); 6) Added noise attenuation recommendations identified through the quarry extension application process that relate to the existing quarry; 7) Updated site plan notes throughout drawings to address all changes, including proposed variations to the Control and Operation of Pit or Quarry (O. Reg. 244/97 Section 0.13); and 8) Minor housekeeping items.

A copy of the revised site plans can be found on <u>https://www.mtnemoquarrypark.com/copy-of-technical-documents</u>. Click on "Proposed Existing Burlington Quarry Site Plan"

Provide reasons for	the site	plan amendme	ent request
---------------------	----------	--------------	-------------

To integrate the existing Burlington Quarry with proposed Burlington Quarry Extension.

Select all that apply *

Enclosed is a sketch/picture outlining proposed changes to the site plan.

Enclosed is a draft version of a page(s) of the site plan altered to demonstrate the desired changes to the site plan.

Final state of the second state of the second

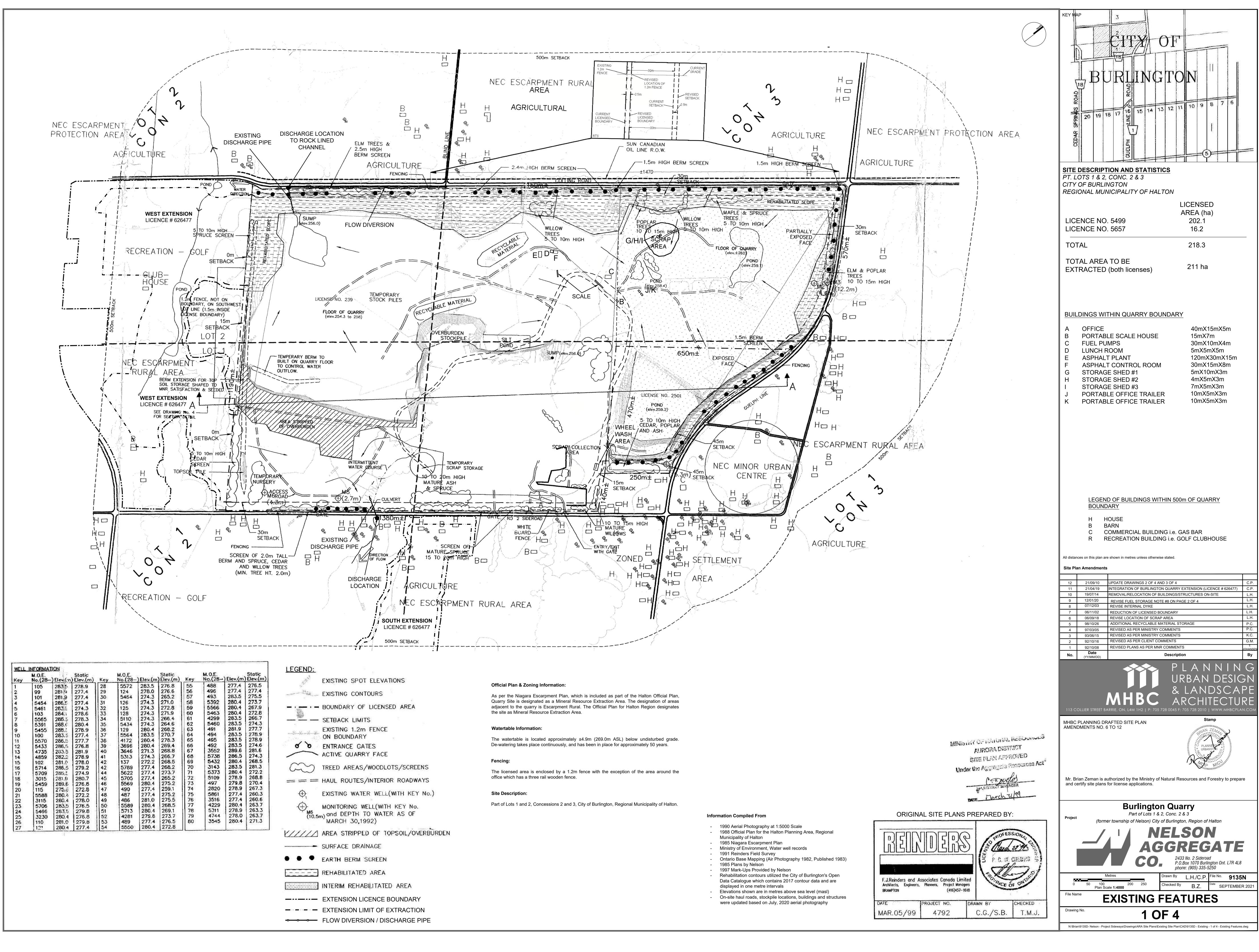
First Name * Quinn
Date (yyyy/mm/dd) * 2021/10/26

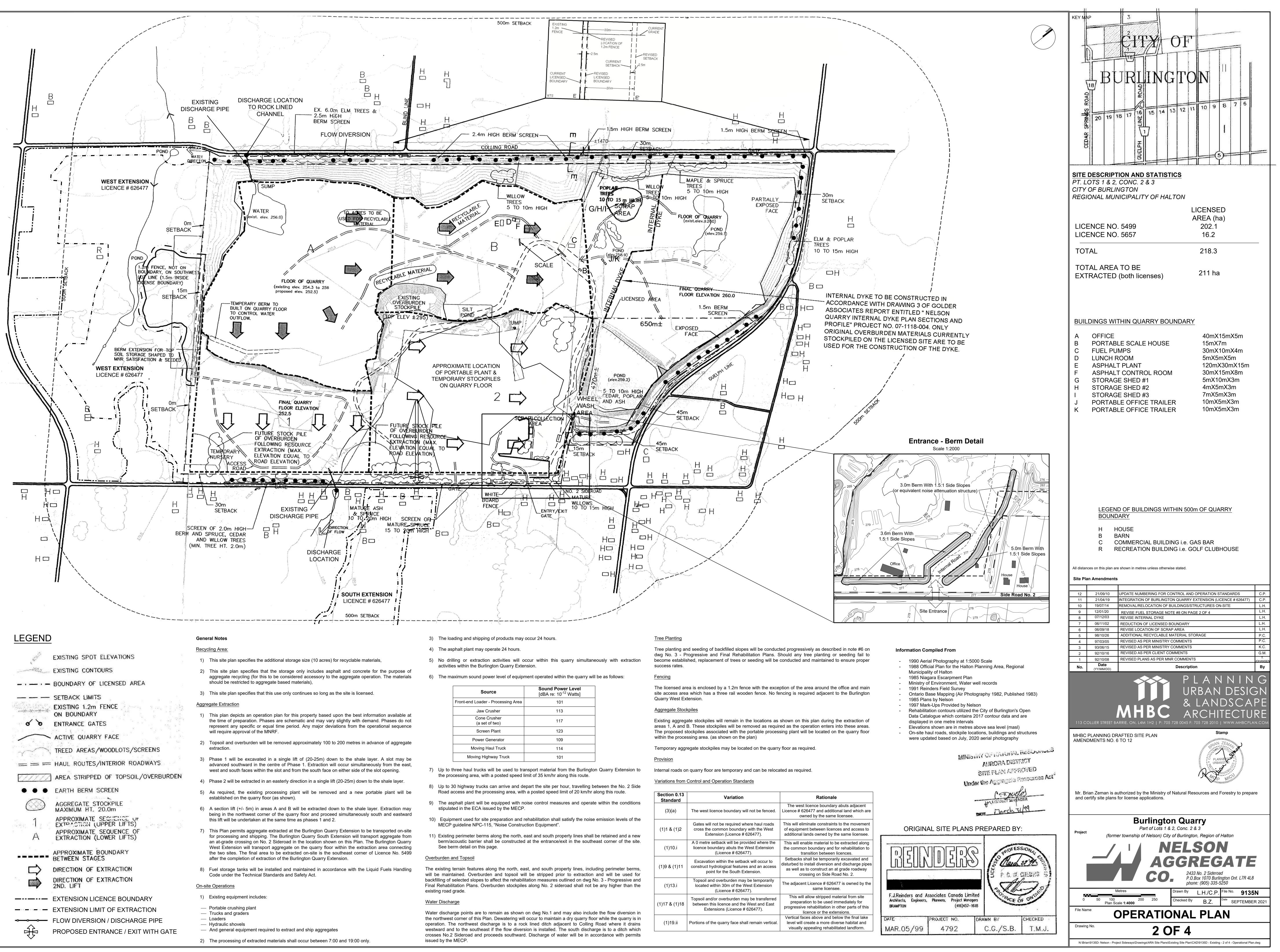
Save Form

Print Form

Clear Form

Attachment 3

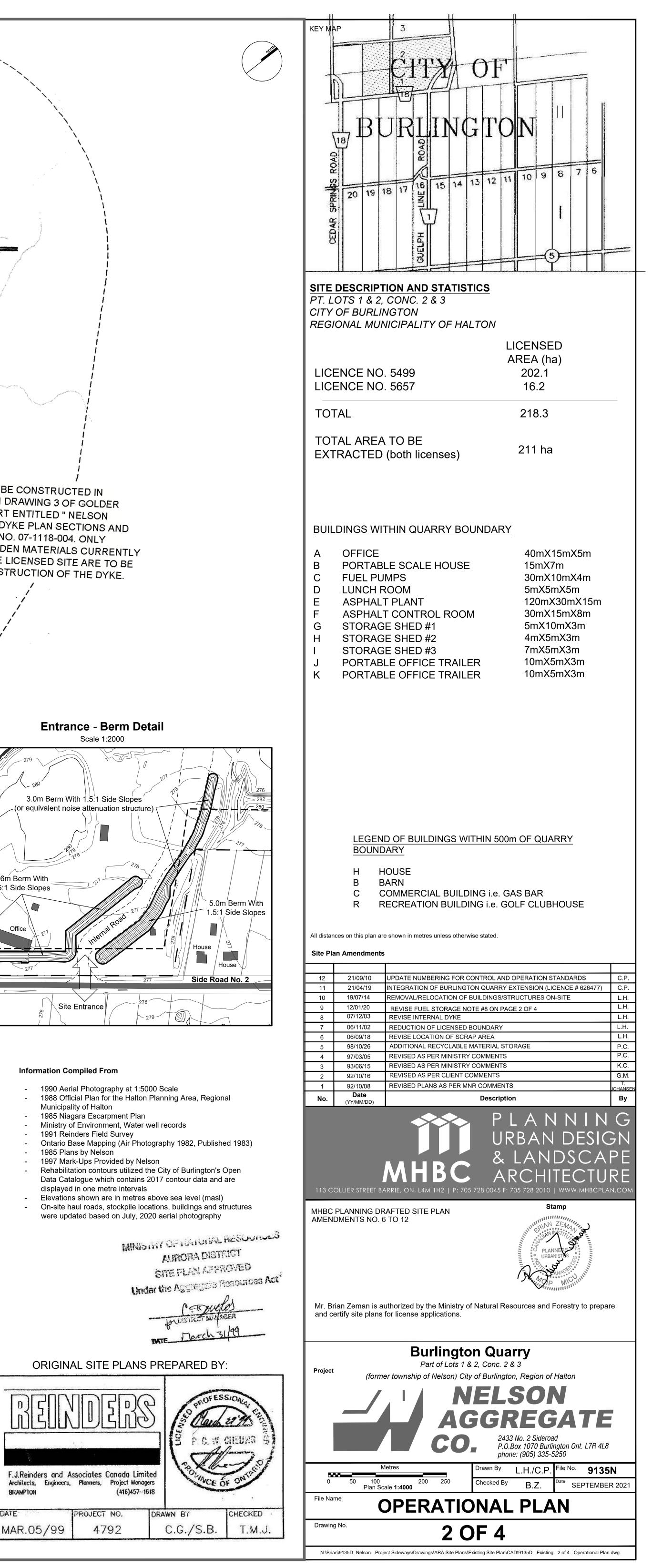


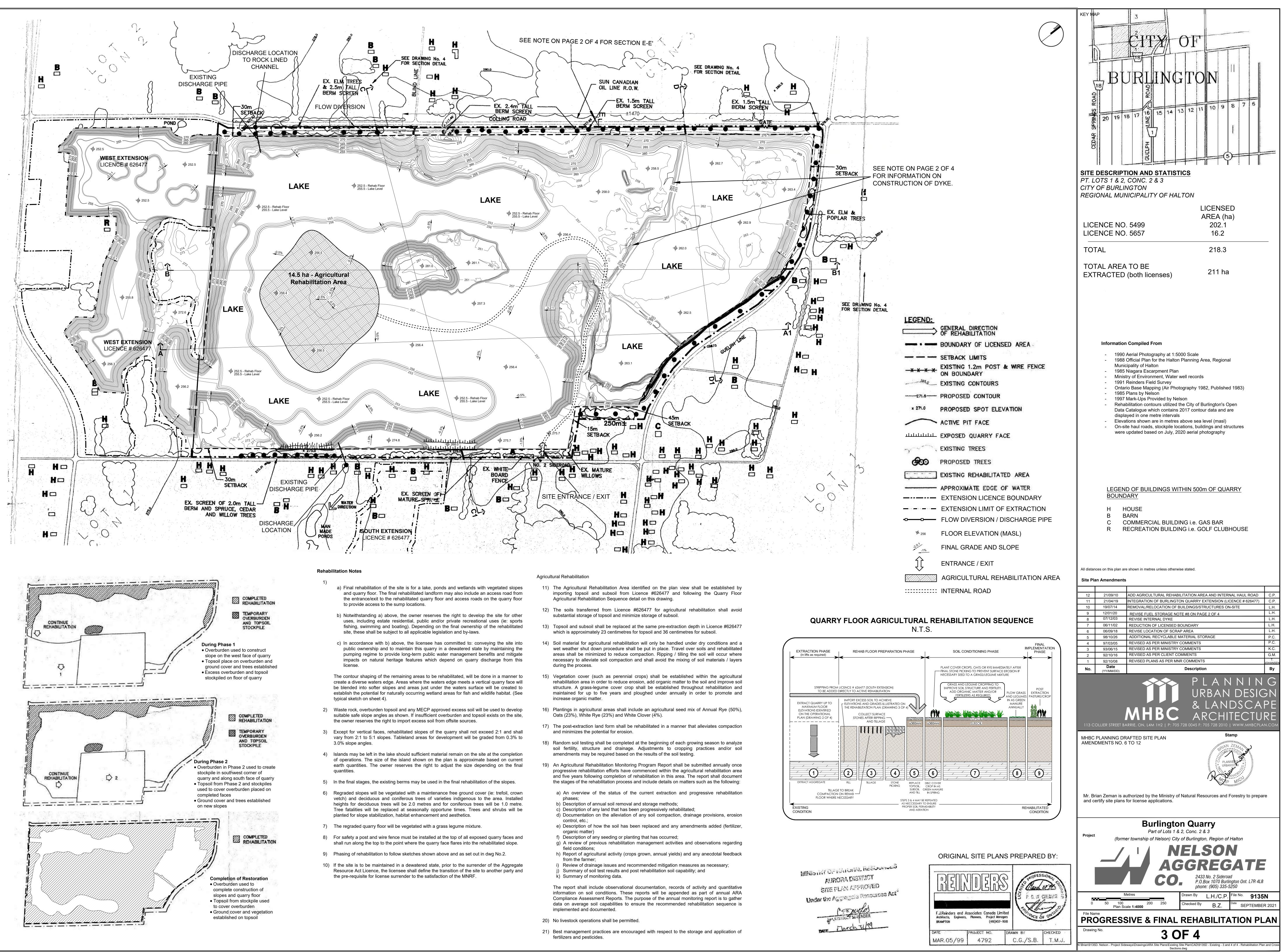


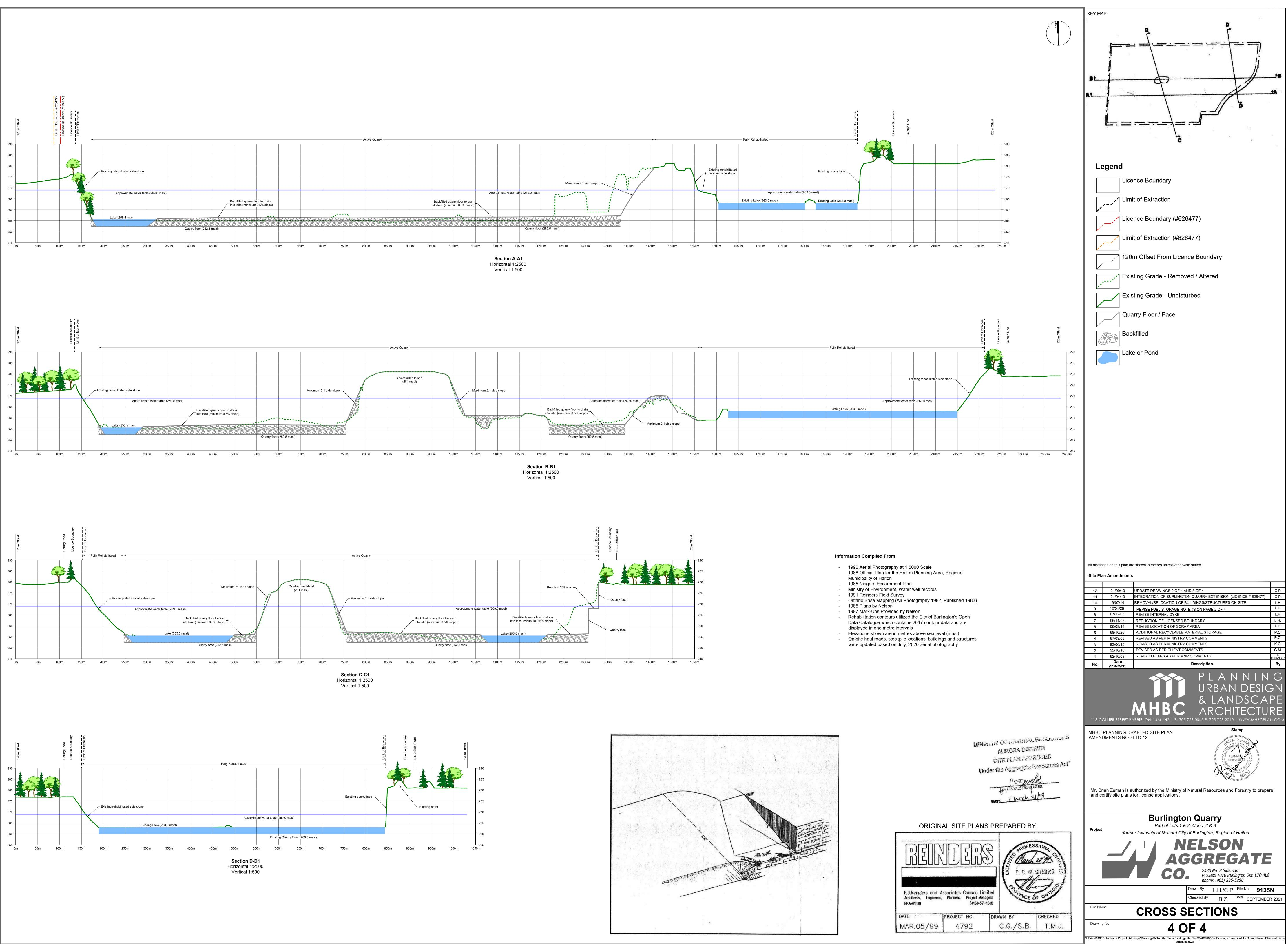
. 4 ³⁸ 9	EXISTING SPOT ELEVATIONS
<u></u>	EXISTING CONTOURS
- · · - · -	BOUNDARY OF LICENSED AREA
 <th>SETBACK LIMITS EXISTING 1.2m FENCE ON BOUNDARY ENTRANCE GATES ACTIVE QUARRY FACE TREED AREAS/WOODLOTS/SCREENS HAUL ROUTES/INTERIOR ROADWAYS</th>	SETBACK LIMITS EXISTING 1.2m FENCE ON BOUNDARY ENTRANCE GATES ACTIVE QUARRY FACE TREED AREAS/WOODLOTS/SCREENS HAUL ROUTES/INTERIOR ROADWAYS
177777	AREA STRIPPED OF TOPSOIL/OVERBURDEN
•••	EARTH BERM SCREEN AGGREGATE STOCKPILE MAXIMUM HT. 20.0m APPROXIMATE SECUENCE OF EXTRACTION (UPPER LIFTS)
A 	APPROXIMATE SEQUENCE OF EXTRACTION (LOWER LIFTS) APPROXIMATE BOUNDARY BETWEEN STAGES DIRECTION OF EXTRACTION
	DIRECTION OF EXTRACTION 2ND. LIFT
	EXTENSION LICENCE BOUNDARY EXTENSION LIMIT OF EXTRACTION
<u> </u>	FLOW DIVERSION / DISCHARGE PIPE PROPOSED ENTRANCE / EXIT WITH GATE

Source	Sound Power Level [dBA re: 10 ⁻¹² Watts]	
Front-end Loader - Processing Area	101	
Jaw Crusher	113	
Cone Crusher (a set of two)	117	
Screen Plant	123	
Power Generator	109	
Moving Haul Truck	114	
Moving Highway Truck	101	

Section 0.13 Standard	Variation	Rationale
(3)(a)	The west licence boundary will not be fenced.	The west licence boundary abuts adjacent Licence # 626477 and additional land which are owned by the same licensee.
(1)1 & (1)2	Gates will not be required where haul roads cross the common boundary with the West Extension (Licence # 626477).	This will eliminate constraints to the movement of equipment between licences and access to additional lands owned by the same licensee.
(1)10.i	A 0 metre setback will be provided where the licence boundary abuts the West Extension (Licence # 626477).	This will enable material to be extracted along the common boundary and for rehabilitation to transition between licences.
(1)9 & (1)11	Excavation within the setback will occur to construct hydrological features and an access point for the South Extension.	Setbacks shall be temporarily excavated and disturbed to install diversion and discharge pipes as well as to construct an at grade roadway crossing on Side Road No. 2.
(1)13.i	Topsoil and overburden may be temporarily located within 30m of the West Extension (Licence # 626477).	The adjacent Licence # 626477 is owned by the same licensee.
1)17 & (1)18	Topsoil and/or overburden may be transferred between this licence and the West and East Extensions (Licence # 626477).	This will allow stripped material from site preparation to be used immediately for progressive rehabilitation in other parts of this licence or the extensions.
(1)19.ii	Portions of the quarry face shall remain vertical.	Vertical faces above and below the final lake level will create a more diverse habitat and visually appealing rehabilitated landform.







CITICITY		
REIN	JDER	LUCENSES
F.J.Reinders and A Architects, Engineers, BRAMPTON		imited onagers 57-1618
DATE	PROJECT NO.	DRAWN BY
MAR.05/99	4792	C.G./